# 8.2 EXISTING HERITAGE TRAIL 1 – NORTH CAMP TRAIL

This trail mainly deals with the military heritage assets in North Camp, but crosses the Basingstoke Canal at the 'Iron Bridge' and continues along Queen's Avenue to include the Head Quarters 4<sup>th</sup> Division Complex and the Alexander Observatory. The trail then turns east following the northern boundary of Wellesley along Alison Road and Thornhill Road taking in the site of Buller Barracks and God's Acre. At the junction with Government Road the trail includes Clayton Barracks before turning away from Wellesley and heading back to North Camp following the route of the Basingstoke Canal.

#### **KEY**

N28

N29

N30

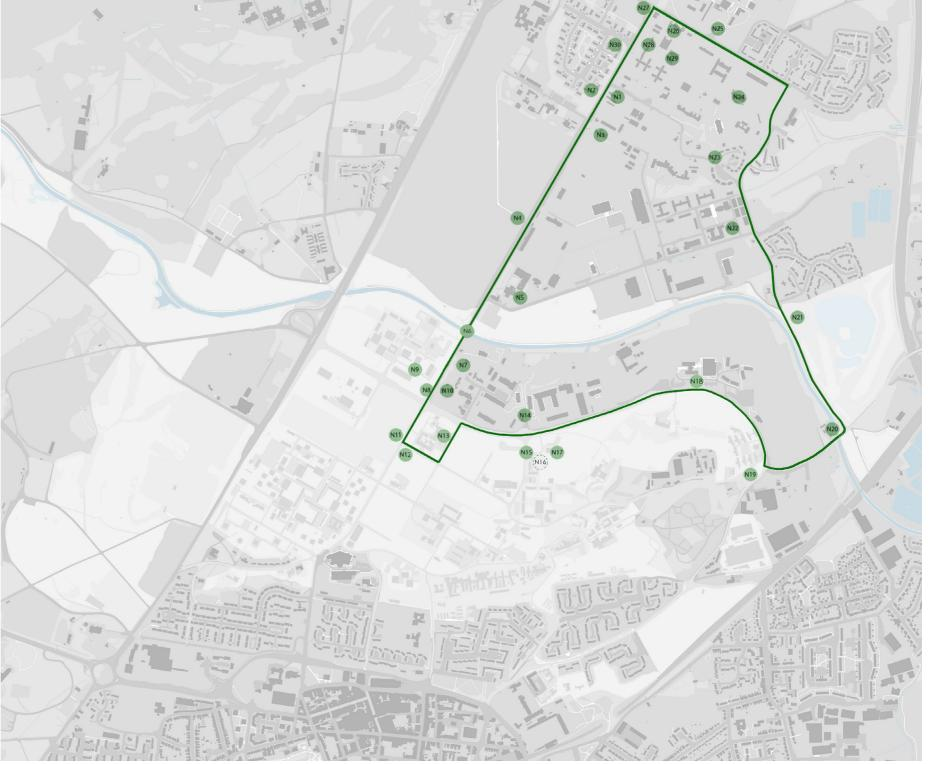
ALDERSHOT MILITARY MUSEUM (START POINT) N1 HAMMERSLEY BARRACKS N2 N3 WAVELL HOUSE N4 QUEEN'S PARADE N5 FOX GYM, OLD SWIMMING BATHS N6 IRON BRIDGE & BASINGSTOKE CANAL N7 ST. ANDREWS CHURCH OF SCOTLAND N8 CAMMELL MEMORIAL N9 SITE OF BROWNING BARRACKS N10 CHURCH OF ST. MICHAEL & ST. GEORGE N11 N12  $8^{\mathrm{TH}}$  DIVISION WORLD WAR ONE MEMORIAL HEADQUARTERS BUILDINGS COMPLEX N13 N14 GALE & TRAVERS BARRACKS N15 SITE OF BULLER BARRACKS N16 ROYAL ARMY SERVICE CORPS MEMORIAL ARCH N17 GODS ACRE N18 ST OMER BARRACKS & SEBASTOPOL BELL CLAYTON BARRACKS BUILDINGS N19 CANAL LOCK & ASH LOCK COTTAGE N20 N21 DAIRY COTTAGES N22 MONS BARRACKS N23 CONNAUGHT HOSPITAL (CENTRE BLOCK) N24 SITE OF TOURNEY BARRACKS N25 LILLE BARRACKS & SITE OF MILITARY PRISON N26 VICTORIAN SCHOOLS N27 NAPIER GARDENS

RAMILLES COPSE & ACC MEMORIAL

SITE OF BLENHEIM & MALPLAQUET BARRACKS

NORMANDY BARRACKS





#### KEY



DOTTED BOUNDARY LINES INDICATES EXISTING MONUMENTS ALONG ROUTE THAT MAY BE RELOCATED SUBJECT TO CONSULTATION AND CONSENTS WITHIN THE ALDERSHOT MILITARY TOWN CONSERVATION AREA



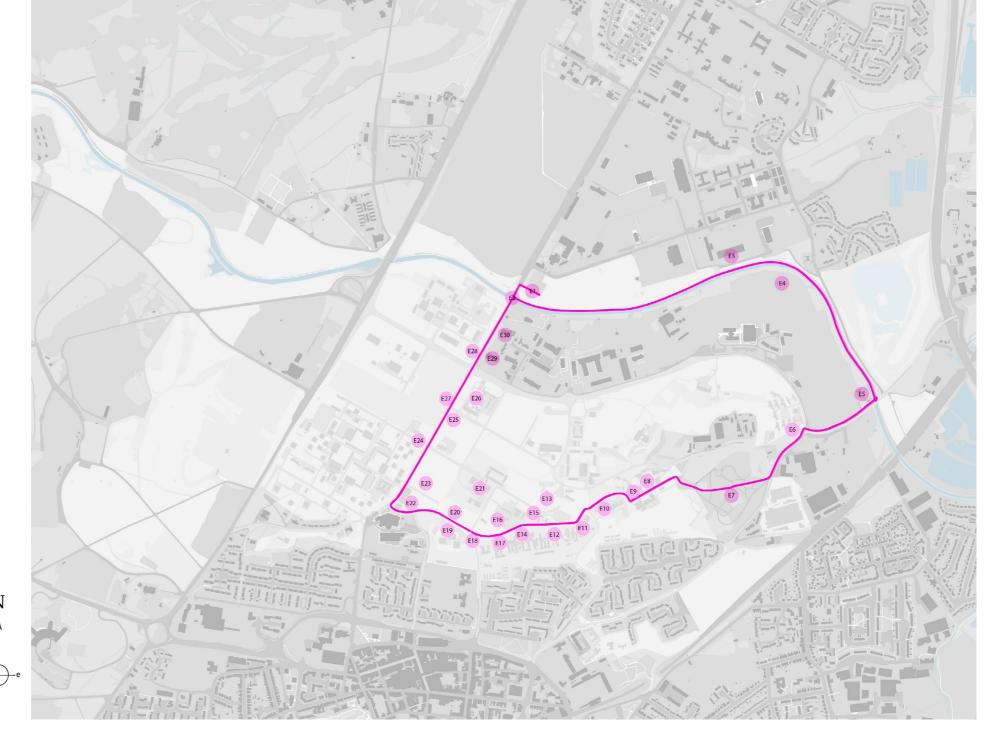


#### EXISTING HERITAGE TRAIL 2 – CENTRAL EAST-WEST TRAIL 8.3

This trail starts at the car park north of the 'Iron Bridge,' then proceed east along the north bank of the Basingstoke Canal towards Ash Lock before turning west along Government Road and proceeding towards Gallwey Road, taking in Clayton Barracks before taking a detour through the Aldershot Military Cemetery. The trail re-joins Gallwey Road and continues along the ridge, joining Hospital Road and includes many important heritage assets such as Cambridge Military Hospital, Fitzwygram House, Mandora Officers Mess and the Royal Army Medical Corps Boer War Memorial. The trail then turns north at the junction with Queen's Avenue. Along Queen's Avenue the trail includes many important monuments and buildings such as Smith Dorrien House, Alexander Observatory and Head Quarters 4th Division Complex, before returning to the start at the 'Iron Bridge.'

KEY	
E1	CAR PARK (START POINT)
E2	IRON BRIDGE & BASINGSTOKE CANAL
E3	MONS BARRACKS (VIEW FROM CANAL PATH)
E4	ST. OMER BARRACKS (VIEW FROM CANAL PATH)
E5	CANAL LOCK & ASH LOCK COTTAGE
E6	CLAYTON BARRACKS BUILDINGS
E7	ALDERSHOT MILITARY CEMETERY
E8	SIGNALLING SCHOOL
E9	FITZWYGRAM HOUSE
E10	MANDORA OFFICERS MESS
E11	LOUISE MARGARET HOSPITAL
E12	NURSES RESIDENCE
E13	SITE OF MANDORA BARRACKS
E14	CAMBRIDGE MILITARY HOSPITAL
E15	CAMBRIDGE HOUSE & STABLE
E16	MCGRIGOR BARRACKS BUILDINGS
E17	GUN HILL HOUSE & WATER TOWER
E18	ROYAL ARMY MEDICAL CORPS BOER WAR MEMORIAL
E19	SITE OF ORIGINAL GOCS HUT AND HEADQUARTERS
E20	GORDON OAK
E21	SITE OF MAIDA BARRACKS
E22	SMITH-DORRIEN HOUSE
E23	MAIDA GYMNASIUM
E24	SITE OF MONTGOMERY LINES
E25	8 <sup>TH</sup> DIVISION MEMORIAL
E26	HEADQUARTERS BUILDINGS COMPLEX
E27	OBSERVATORY
E28	CAMMELL MEMORIAL
E29	CHURCH OF ST MICHAEL & ST GEORGE

ST ANDREWS CHURCH OF SCOTLAND







# 8.4 EXISTING HERITAGE TRAIL 3 – CENTRAL NORTH-SOUTH TRAIL

This trail starts at the car park north of the 'Iron Bridge,' then proceed south along Queen's Avenue before turning west into Browning Barracks visiting Balloon Square. The trail then continues west along Alison Road, turning south and follows the route of Farnborough Road until it reaches the Wellington Statue and Garrison Church. Heading north towards Knollys Road the trail includes the Prince Consorts Library and Pediment Sculpture. The trail heads east along Knollys Road until it reaches the junction with Hospital Hill and Queen's Avenue. Turning east along Pennefather's Road, the trail includes the 1960s Montgomery Lines Mess, IRA Bomb Victims Memorial and Tumulus, before heading south towards the Montgomery Stone. The trail returns to its start along Queen's Avenue.

#### KEY

CI	CAR PARK (START POINT)
C2	IRON BRIDGE & BASINGSTO

BRIDGE & BASINGSTOKE CANAL C3 ST ANDREWS CHURCH OF SCOTLAND

C4

C5 SITE OF BROWNING BARRACKS C6 SITE OF ROW BARGE INN

C7 SITE OF ROYAL ALDERSHOT OFFICERS CLUB

C8 SITE OF NORMANDY BARRACKS

C9 BERESFORD MEMORIAL

C10 SITE OF BRUNEVAL BARRACKS

C11 SITE OF BADAJOS BARRACKS

C12 WELLINGTON STATUE

ROYAL GARRISON CHURCH OF ALL SAINTS C13

WILLEMS AVENUE C14

SITE OF WILLEMS BARRACKS C15

SITE OF SALAMANCA BARRACKS C16

C17 PRINCE CONSORTS LIBRARY

C18 PEDIMENT SCULPTURE

C19 OLD CAB STAND

 $2^{\mbox{\tiny ND}}$  DIVISION WORLD WAR ONE MEMORIAL C20

C21 IRA BOMB VICTIMS MEMORIAL

C22 TUMULUS

C23 MONTGOMERY LINES OFFICERS MESS

SITE OF RHINE BARRACKS

RAMSDEN WALL MEMORIAL

MONTGOMERY LINES BAND BUILDING

HOPE GRANT'S ROAD & SITE OF MAIDA BARRACKS

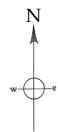
8<sup>TH</sup> DIVISION WORLD WAR ONE MEMORIAL

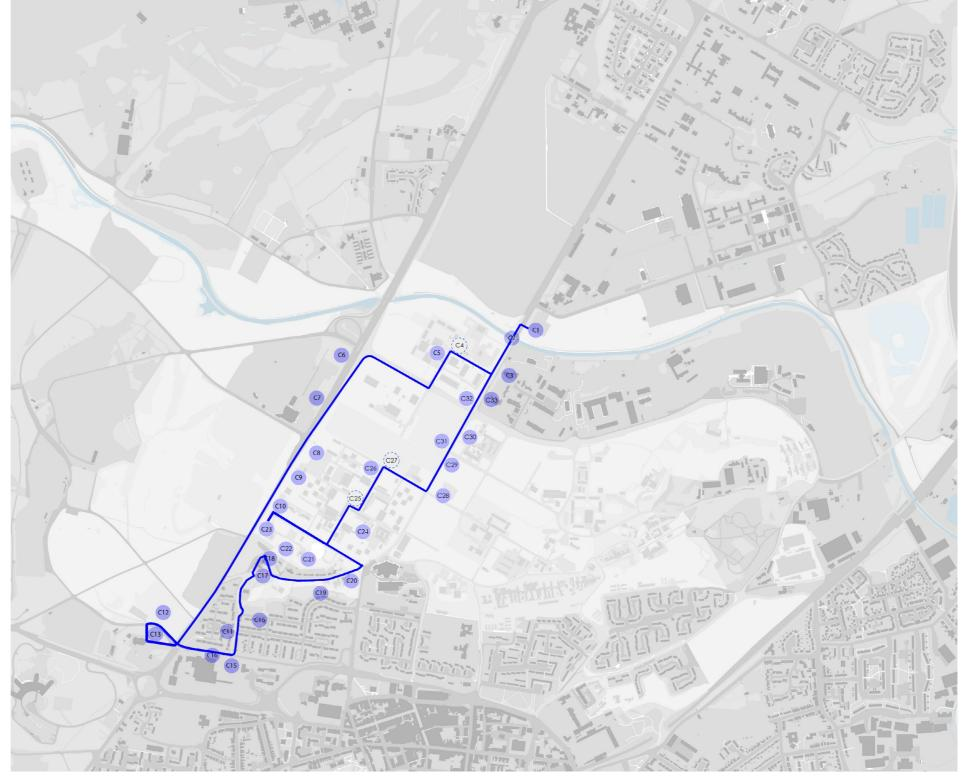
HEADQUARTERS BUILDING

C31 OBSERVATORY

CAMMELL MEMORIAL

CHURCH OF ST MICHAEL & ST GEORGE







DOTTED BOUNDARY LINES INDICATES EXISTING MONUMENTS ALONG ROUTE THAT MAY BE RELOCATED SUBJECT TO CONSULTATION AND CONSENTS WITHIN THE ALDERSHOT MILITARY TOWN CONSERVATION AREA

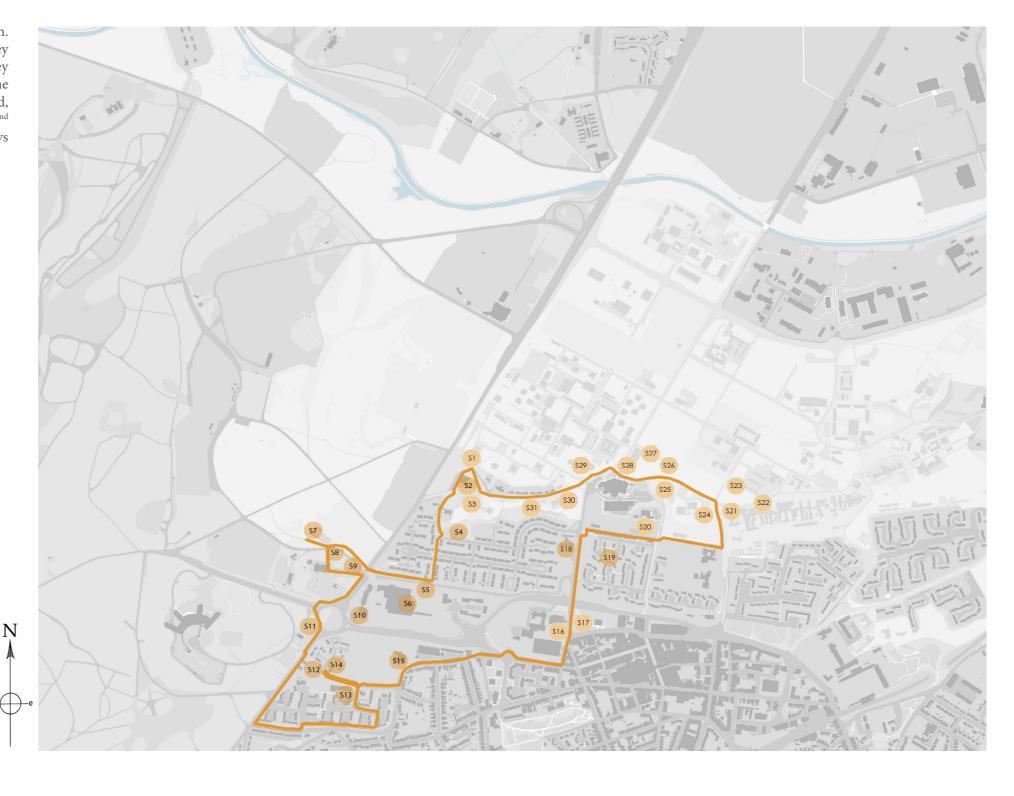




# EXISTING HERITAGE TRAIL 4 – SOUTH CAMP

This trail mainly deals with the military camp outside Wellesley to the south. The trail starts at the Prince Consorts Library then heads south out of Wellesley where it visits Wellington Statue and other heritage assets. It returns to Wellesley via Gunhill Road where it visits Gun Hill House, McGrigor Barracks and the Cambridge Military Hospital. The trail then turns west along Hospital Road, visiting the Gordon Oak, Smith Dorrien House, Maida Gymnasium and the 2nd Division World War One Memorial, before returning to the start along Knollys

**KEY** S1 PRINCE CONSORTS LIBRARY CAR PARK (START POINT) S2 PEDIMENT SCULPTURE S3 PRINCE CONSORTS LIBRARY S4 SITE OF BADAJOS BARRACKS S5 WILLEMS AVENUE SITE OF WILLEMS BARRACKS S7 WELLINGTON STATUE S8 ROYAL GARRISON CHURCH OF ALL SAINTS S9 OLD CONTEMPTIBLES AVENUE & MEMORIAL GATES S10 WILLEMS BARRACKS GATES S11 ROYAL PAVILION GUARDROOM S12 BEAUMONT BARRACKS GATES S13 BEAUMONT RIDING SCHOOL BEAUMONT BARRACKS GUARDROOM S14 S15 VETERINARY STABLES & HOSPITAL SITE OF WARBURG BARRACKS S16 PRINCES GARDENS S17 UNION BUILDINGS S18 SITE OF TALAVERA BARRACKS S19 S20 **QUEEN MARY'S NURSERY** S21 GUN HILL HOUSE & WATER TOWER S22 CAMBRIDGE MILITARY HOSPITAL S23 MCGRIGOR BARRACKS BUILDINGS S24 ROYAL ARMY MEDICAL CORPS BOER WAR MEMORIAL S25 SITE OF ORIGINAL GOC'S HUT & HEADQUARTERS S26 GORDON OAK SITE OF MAIDA BARRACKS SMITH-DORRIEN HOUSE & MAIDA GYMNASIUM MONTGOMERY LINES 2<sup>ND</sup> DIVISION WORLD WAR ONE MEMORIAL OLD CAB STAND







# 8.6 PROPOSED HERITAGE TRAIL 5 – THE WELLESLEY HERITAGE TRAIL

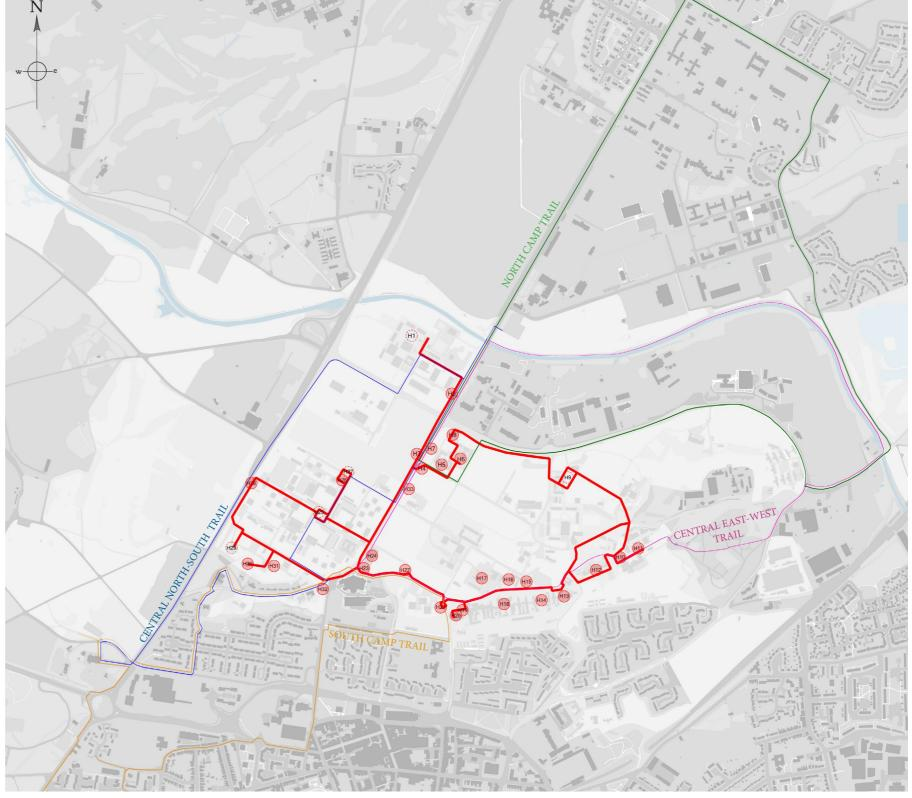
This new trail is intended to include the heritage buildings and monuments within Wellesley and link into the four existing trails outlined on the previous pages.

The trail starts at the at Balloon Square, then heads along Queens Avenue to the Cammell Memorial and passes the Alexander Observatory. It then turns east along Alison Road to the Head Quarters 4<sup>th</sup> Division complex of buildings, taking in the 8<sup>th</sup> Division World War One Memorial, post office, stables, Military Police Barracks, Alison's House and Cranbrook House. The trail the continues east towards Gods Acre, before turning towards Hospital Road wand the ridge. The trail turns west along Gallwey Road taking in Fitzwygram House, the Signalling School and Mandora Officers Mess.

It then moves towards the Cambridge Military Hospital complex of buildings. The trail then takes another slight detour to the south down Gun Hill to visit Royal Army Medical Corps Boer War Memorial, before returning to Hospital Road where it passes the Gordon Oak, Smith Dorrien House and Maida Gymnasium. The trail then enters the former Montgomery Lines area, visiting the Ramsden Wall Memorial, and taking slight detour north to take in the Band Practice Room and the Montgomery Stone. The trail then moves towards the Farnborough Road, visiting the Beresford Memorial, and then heading south to Pennefather's Road. Here, the trail takes in the 1960s Montgomery Lines Mess, the IRA Bomb Victims Memorial and the Tumulus. It then heads west to the 2<sup>nd</sup> Division World War One Memorial. The visitor can then carry on north up Queens Avenue, perhaps taking in the Stanhope Lines, before returning to the start point at Balloon Square.

#### **KEY**

H1	BALLOON SCHOOL MEMORIAL (START	H18	CAMBRIDGE MILITARY HOSPITAL
	POINT)	H19	WATER TOWER
H2	CAMMELL MEMORIAL	H20	GUN HILL HOUSE
Н3	THE OBSERVATORY	H21	ROYAL ARMY MEDICAL CORPS BOER WAR
H4	$8^{TH}$ DIVISION WORLD WAR ONE		MEMORIAL
	MEMORIAL	H22	GORDON OAK
H5	HEAD QUARTERS 4 <sup>th</sup> DIVISION	H23	SMITH DORRIEN HOUSE
H6	STABLE BLOCK	H24	MAIDA GYMNASIUM
H7	THE POST OFFICE	H25	RAMSDEN WALL MEMORIAL
H8	ALISONS HOUSE & CRANBROOK HOUSE	H26	MONTGOMERY LINES BAND BUILDING
H9	ROYAL ARMY SERVICE CORPS MEMORIAL ARCH & GODS ACRE	H27	MONTGOMERY STONE
H10	FITZWYGRAM HOUSE	H28	BERESFORD MEMORIAL
		H29	OFFICERS MESS BLOCK
H11	SIGNALLING SCHOOL	H30	TUMULUS
H12	MANDORA OFFICERS MESS	H31	IRA BOMB VICTIMS MEMORIAL
H13	LOUISE MARGARET HOSPITAL	H32	2 <sup>ND</sup> DIVISION WORLD WAR ONE MEMORIAL
H14	NURSES RESIDENCE	H33	STANHOPE LINES PARADE GROUND
T T 1 F	OT MICHAELOHOLOE		



## KEY



DOTTED BOUNDARY LINES INDICATES EXISTING MONUMENTS ALONG ROUTE THAT MAY BE RELOCATED SUBJECT TO CONSULTATION AND CONSENTS WITHIN THE ALDERSHOT MILITARY TOWN CONSERVATION AREA



H15 ST. MICHAELS HOUSEH16 CAMBRIDGE HOUSEH17 MCGRIGOR BARRACKS



# **BUILDING RECORDING**



Historic postcard view of the Canal Bridge at Aldershot, 1870

# 9.0 BUILDING RECORDING

9.1 INTRODUCTION

9.1.1 Purpose of Recording Buildings9.1.2 Consultation and Guidance

9.1.3 Parameters and Criteria for Recording Buildings

9.2 TYPES OF RECORDING

Category A Category B Category C

9.3 PROGRAMME OF RECORDING

9.4 DEPOSIT, DISSEMINATION & PUBLICATION





# 9.0 BUILDING RECORDING

#### 9.1 INTRODUCTION

In advance of development of each heritage asset, a strategy for the recording is required. It is anticipated that most building categories on the site will need to be recorded in some form because proposed development is likely to affect statutory heritage assets in their own right or other assets on land which has a statutory designation, for example, the Conservation Area.

The recording of heritage assets would be required in the following contexts:

- Demolition within a Conservation Area
- Demolitions/alterations and refurbishment to structures contained within curtilages of Listed Buildings
- Demolitions, alterations and refurbishments to statutorily Listed Structures
- Demolitions, alterations or refurbishments in relation to locally Listed Buildings or structures
- Removal/relocation of monuments or memorials.

The level and degree of recording required for each heritage asset, whether building or structure, is the subject of this section of the document. This section sets out a broad strategy for different classes of recording and the tables in the following pages establish which class is to be applied to each structure across Wellesley.

The intention is to provide an agreed format and structure for the recording of buildings across Wellesley, which can be applied in the later more detailed phases of work within individual phases of development. In doing so it is intended that an archive of records of all existing assets on the site will be collected and collated over the duration of the development of the site.

### 9.1.1 PURPOSE OF RECORDING BUILDINGS

Records of historic buildings are compiled:

- ...to promote the understanding and appreciation of historic buildings, individually and collectively;
- to inform the day-to-day and long-term management and use of individual buildings;
- to secure an understanding of a building and its significance sufficient to inform the preparation of a scheme of conservation, repair or alteration, or decisions relating to such a scheme as part of the planning or conservation process;
- to document buildings, or parts of buildings, which may be lost as a result of demolition, alteration or neglect;

- to assess the significance of groups of buildings, settlements and landscapes, and provide a basis for strategic heritage management;
- to provide underpinning data for thematic, topographic or periodspecific works of synthesis by recording a sample of surviving structures:
- to inform academic research across a range of disciplines;
- to deposit a permanent record in an established archive.'

#### It should be borne in mind that:

- 'A record should chart the historical development of the building or site, explaining and illustrating what is significant and providing dates for significant parts or phases of development wherever possible;
- A record should aim to be accurate, clear and concise;
- The scope and level of the record and its limitations should be stated;
- A record should make a clear distinction between observation and interpretation, thereby allowing data to be reinterpreted at a later date;
- Wherever practicable a record should take account of the site's context, including its wider archaeology, known and potential, whether in terms of below-ground deposits or of landscape archaeology;
- a record should include an indication of any sources consulted;
- a record should identify its compilers and give the date of creation, and any subsequent amendments should be similarly endorsed;
- a record should seek to embody the benefits of peer review;
- the report and supporting material should be produced in a medium which can be copied easily and which ensures archival stability;
- a record should be made accessible through deposit in a permanent archive and signposting in a recognised internet finding aid.'

#### Further:

'It is important that those creating a record should be mindful at all times of:

- the rights and sensitivities of owners and occupants;
- the health-and-safety implications of working in historic buildings.

This document is not intended to be definitive. Circumstances will often arise when those involved with the care, repair or understanding of an historic

building require records with an emphasis or content which may differ from those described below. It is expected however, that the forms of record outlined here will fulfil the requirements of the majority of those for whom historical understanding is the principal objective.

#### 9.1.2 CONSULTATION AND GUIDANCE

Advice on the type of recording and the strategy was sought from form to Rushmoor Borough Council as part of the general consultation regarding the heritage strategy for the development of Wellesley. English Heritage guidance on recording buildings has also been referenced. *Understanding Historic Buildings: A Guide to Good Recording Practice* (2006), sets out methods and types of recording of historic buildings in order that we can better understand of such structures.

### 9.1.3 PARAMETERS & CRITERIA FOR RECORDING BUILDINGS

The type of recording to be attributed to individual buildings and structures or to a group of structures depends on its significance. Levels of significance are attributed to assets according to a number of factors including:

- Statutory significance
- Architectural or aesthetic significance
- Significance of location or setting
- Practical significance

The significance of individual buildings and building groups has already been assessed in the detailed heritage area studies that comprise section 4 of this document.





### 9.2 TYPES OF RECORDING

Different levels of recording have been formulated in accordance with advice from Rushmoor Borough Council and using suggested guidance provided by English Heritage. Categories of recording from A-C set out below are intended to broadly reflect Levels 1-4 of English Heritage's advice and should be interpreted in that context.

At its simplest, Category C is a brief record of the building and would be applied to the least significance structures or buildings.

At its most detailed, Category A would provide the highest level of recording and would be applied to the most significant structures or buildings.

For all categories, any historic information discovered should be included. The information on individual buildings should also be accompanied by an overall description of the site and its historical development. In regard to foundation stones and plaques, these should all be recorded as part of the building to which they belong.

### **CATEGORY C**

Category C is essentially a basic visual record, supplemented by the minimum descriptive information needed to identify the building's location, age and type. This is the simplest record, typically undertaken when the objective is to gather basic information a building. Category C surveys will generally be of exteriors only, although they may include superficial interior inspection for significant features.

A Category C record will typically consist of:

- An outline of the building plan shown in relationship to its surroundings
- A photograph of the exterior
- A general building description and condition summary

This category of recording would apply to a high proportion of the typical 1960s barrack buildings intended to be removed.

# **CATEGORY B**

This is a descriptive and partially analytical record, made in circumstances similar to those of Category C, but when more information is needed. Both the exterior and the interior will be viewed, described and photographed. The record will comprise an introductory description followed by some account of the building's origins, development and use. It may also any include photographic records and plans that may be required to illustrate the building's appearance and structure. Information contained in the record will mostly have been obtained through an examination of the building itself and if documentary sources are used they are likely to be those which are most readily accessible, such as historic Ordnance Survey maps and other published sources.

A Category B record will typically consist of:

- An outline of the building plan shown in relationship to its surroundings
- Measured survey floor plans, including ceiling, window and door heights
- Photographs of each external elevation and typical internal photographs
- Photographs of any significant details
- A more detailed building description and condition summary

This would apply to slightly higher status 1960s buildings, which might have interesting internal features and all of the Victorian buildings due to be removed.

#### **CATEGORY A**

Category A provides a comprehensive analytical record and is appropriate for buildings of special importance. All listed buildings and some locally listed and curtilage listed buildings would be recorded to this level of detail. Category A will draw on the full range of available archival resources, discuss in detail the building's origins, development and use, and analyse the building's significance in terms of architectural, social, regional or economic history. The detail of the survey drawings will also be greater than at other levels. The record will discuss the building's broader stylistic or historical context and importance.

A Category A record will typically consist of:

- Building plan shown in relationship to surrounding buildings.
- Full measured survey, including floor plans, all elevations and typical sections
- Photographs of each external elevation and internal photographs of every room
- Photographs of any significant details
- A detailed building description and condition survey

#### 9.3 PROGRAMME OF RECORDING

A detailed programme for the recording of individual buildings would be established at the start of development of each heritage asset. In the case of buildings to be removed, building recording must be completed before demolition begins. Similarly, all Listed and Locally Listed buildings undergoing alterations and partial demolition must be recorded before any works commence.

### 9.4 DEPOSIT, DISSEMINATION & PUBLICATION

Information collated through the recording of buildings would be deposited in the Smith Dorrien Office at Wellesley and made available for public consultation. Building records may also be deposited in other local and national archives in the public domain as appropriate, to be agreed with Rushmoor Borough Council and/or MoD Estates Division if required.





# 9.5 LEVEL OF RECORDING REQUIRED FOR HERITAGE ASSETS

Building No.	Name of Building	Statutory Consents Required	Retain/ Demolish*	Recording Category Required
Listed Bui	ldings			
L1	Head Quarters 4 <sup>th</sup> Division	Listed Building (Grade II)	Retain	Type A
L1A	Post Office	Curtilage Listed Local Importance	Retain	Type A
L2	The Alexander Observatory	Listed Building (Grade II)	Retain	Type A
L3	Maida Gymnasium	Listed Building (Grade II)	Retain	Type A
L4	Smith Dorrien House	Listed Building (Grade II)	Retain	Type A
L5	Cambridge Military Hospital	Listed Building (Grade II)	Retain	Type A
L6	Fitzwygram House	Listed Building (Grade II)	Retain	Type A
1 Brownin	ng Barracks			
1A	Frost Block	Hybrid Application	Demolish	Type C
1B	Ridgeway-Blythe Block	Hybrid Application	Demolish	Type C
1C	Harden Block	Hybrid Application	Demolish	Type C
1D	Farmer Block	Hybrid Application	Demolish	Type C
1E	Gymnasium/Squash Courts	Hybrid Application	Demolish	Type C
1F	Unknown	Hybrid Application	Demolish	Type C
1G	Main Kitchen and JR Clubs	Hybrid Application	Demolish	Type C
1H	Pearson Block	Hybrid Application	Demolish	Type C
1I	Former Stables	Hybrid Application	Demolish	Type C
1]	Unknown	Hybrid Application	Demolish	Type C
1K	Warrant Officer's and Sergeant's Mess	Hybrid Application	Demolish	Type C
1L	Med. Sqn SHQ	Hybrid Application	Demolish	Type C
1M	Med SQN/A Squadron Headquarters/stores	Hybrid Application	Demolish	Type C
1N	Stores	Hybrid Application	Demolish	Type C
10	Vehicle Workshop	Hybrid Application	Demolish	Type C
1P	Vehicle Workshop	Hybrid Application	Demolish	Type C
1Q	Quartermaster's Office and Stores	Hybrid Application	Demolish	Type C
	ne Forces Museum	7		71
2A	Office/Administration	Hybrid Application	Demolish	Type C
2B	Guard Room/Administration	Hybrid Application	Demolish	Type C
2C	Guard House	Hybrid Application	Demolish	Type C
2D	Unknown	Hybrid Application	Demolish	Type C
3 Depot	- Charletti	11/0114119911441011		17,700
3A	Transport and Services Workshop	Hybrid Application	Demolish	Type C
3B	Oil and Gas Store	Hybrid Application	Demolish	Type C
3C	Workshop/Office	Hybrid Application	Demolish	Type C
3D	Transport and Services Workshop	Hybrid Application	Demolish	Type C
3E	Office/Storage/Administration	Hybrid Application	Demolish	Type C
3F	Unknown	Hybrid Application	Demolish	Type C
3G	Unknown	Hybrid Application	Demolish	Туре С
3H	Unknown	Hybrid Application	Demolish	Type C
3I	Unknown	Hybrid Application	Demolish	Type C
3J	Unknown	Hybrid Application	Demolish	Type C
	stration Block	, ,TI	1	-/1-0
4A	Aspire Transport Services	Hybrid Application	Demolish	Type C
	Electric Substation 2/32	Hybrid Application	Demolish	Type C
4B			Demolish	Type C
	Unknown	I Hyprid Application		1,100
4C	Unknown Aspire Transport services	Hybrid Application		Type C
4C 4D	Aspire Transport services	Hybrid Application	Demolish	Type C
4C 4D 4E	Aspire Transport services Electric Substation	Hybrid Application Conservation Area	Demolish Demolish	Type C Type C
4C 4D 4E 4F	Aspire Transport services  Electric Substation  Electric Substation	Hybrid Application	Demolish	
4C 4D 4E 4F 5 Norman	Aspire Transport services  Electric Substation  Electric Substation  dy Barracks	Hybrid Application Conservation Area Conservation Area	Demolish Demolish*	Туре С
4C 4D 4E 4F <b>5 Norman</b> 5A	Aspire Transport services  Electric Substation  Electric Substation  tdy Barracks  Vehicle Workshop & Stores	Hybrid Application Conservation Area Conservation Area Hybrid Application	Demolish Demolish*  Demolish	Type C
4E 4F <b>5 Norman</b> 5A 5B	Aspire Transport services  Electric Substation  Electric Substation  tdy Barracks  Vehicle Workshop & Stores  Band Practice Room	Hybrid Application Conservation Area Conservation Area Hybrid Application N/A	Demolish Demolish*  Demolish Retain	Type C Type C Type B
4C 4D 4E 4F 5 Norman	Aspire Transport services  Electric Substation  Electric Substation  tdy Barracks  Vehicle Workshop & Stores	Hybrid Application Conservation Area Conservation Area Hybrid Application	Demolish Demolish*  Demolish	Type C

5F	Barrack Accommodation	Hubrid Application	Demolish	Time C
5G	Store Store	Hybrid Application Hybrid Application	Demolish	Type C Type C
5H	Radio Store	Conservation Area	Demolish*	7.
5П 5I	Unknown		Demolish	Type C
	Education Block	Hybrid Application	Demolish	Type C
5J 5K		Hybrid Application	Demolish	Type C
5L	Sleeping Quarters & Storage Block	Hybrid Application	Demolish	Type C
	Kitchens & Dining Room em Barracks	Hybrid Application	Demoiisn	Type C
6A	Accommodation Mess	Conservation Area	Demolish*	Type C
6B		Conservation Area	Demolish*	7.1
6C	Garage Block	Conservation Area	Demolish*	Type C
6D	Band Practice Room	Conservation Area	Demolish*	Type B
6E	Garage/Vehicle Canopy Lines Store	Conservation Area	Demolish*	Type C
ог 6F		Conservation Area	Demolish*	Type C
6G	Sleeping Quarters & Storage Block	Conservation Area	Demolish*	Type C
	Kitchen & Dining Room		Demolish*	Type C
6H	Vehicle Workshop	Conservation Area		Type C
6I	Barrack Accommodation	Conservation Area	Demolish*	Type C
6J	Barrack Accommodation	Conservation Area	Demolish*	Type C
6K	Barrack Accommodation	Conservation Area	Demolish*	Type C
6L	Darrack Hoodininoaation	Conservation Area	Demolish*	Type C
6M	Barrack Accommodation	Conservation Area	Demolish*	Type C
6N	Barrack Accommodation	Conservation Area		Type C
60	EOD High Risk Search Group	Conservation Area	Demolish*	Type C
6P	Education Block	Conservation Area	Demolish*	Type C
	eval Barracks	la		
7A	Sleeping Quarters & Storage Block	Conservation Area	Demolish*	Type C
7B	Vehicle Workshop	Conservation Area	Demolish*	Type C
7C	Kitchens & Dining Room	Conservation Area	Demolish*	Type C
7D	Barrack Accommodation	Hybrid Application	Demolish	Type C
7E	Barrack Accommodation	Hybrid Application	Demolish	Type C
7F	Barrack Accommodation	Hybrid Application	Demolish	Type C
7G	Barrack Accommodation	Hybrid Application	Demolish	Type C
7H	Barrack Accommodation	Hybrid Application	Demolish	Type C
7I	Barrack Accommodation	Hybrid Application	Demolish	Type C
7J	Unknown	Hybrid Application	Demolish	Type C
7K	Band Practice Room	Hybrid Application	Demolish	Type B
7L	M T Office	Hybrid Application	Demolish	Type C
7M	Accommodation Mess	Hybrid Application	Demolish	Type C
7N	Accommodation Mess	Hybrid Application	Demolish	Type C
70	Garage/Store	Conservation Area	Demolish*	Type C
7P	Store	Conservation Area	Demolish*	Туре С
7Q	Store	Conservation Area	Demolish*	Туре С
7R	Squash Courts	Conservation Area	Demolish*	Type C
7S	Store	Conservation Area	Demolish*	Type C
7T	Army Healthcare Block	Conservation Area	Demolish*	Type C
8 Rhine	e Barracks			
8A	77 AEC	Conservation Area	Demolish*	Туре В
8B	Lines Store	Conservation Area	Demolish*	Туре С
8C	Kitchen & Dining Room	Conservation Area	Demolish*	Type C
8D	Sleeping Quarters & Storage Block	Conservation Area	Demolish*	Туре С
8E	Former Doctor's clinic	Conservation Area	Demolish*	Type C
8F	Barrack Accommodation	Conservation Area	Demolish*	Type C
8G	Barrack Accommodation	Conservation Area	Demolish*	Type C
8H	Barrack Accommodation	Conservation Area	Demolish*	Type C
8I	Band Practice Room	Conservation Area	Demolish*	Туре В
8J	Vehicle Workshop	Conservation Area	Demolish*	Type C
8K	Store	Conservation Area	Demolish*	Type C
9 Knoll	ys Road			
9A	Bradgate Headquarters office building	Conservation Area	Demolish/	Туре В

9B	Bradgate Headquarters office building Annex	Conservation Area	Demolish*	Type C
9C	Unknown	Conservation Area	Demolish*	Туре С
9D	Unknown	Conservation Area	Demolish*	Туре С
9E	Officer's Mess Block	Conservation Area	Demolish/ Alteration*	Туре В
9F	Prefab Building	Conservation Area	Demolish*	Туре С
9G	Officer's Mess Block	Conservation Area	Demolish/ Alteration*	Туре В
9H	Aldous House	Conservation Area	Demolish*	Туре С
10	Cab Stand and Parcels Offices	Conservation Area	Demolish/ Alteration*	Туре В
11	Civil Service Club	Conservation Area	Demolish*	Туре В
Head Q	uarters 4th Division	'		, ,,
12	Alisons House	Curtilage Listed Locally Listed	Retain	Type A
13	Cranbrook House	Curtilage Listed Locally Listed	Retain	Type A
14A	Offices/Various Departments/Former MP Barracks	Curtilage Listed Locally Listed	Demolish/ Alteration*	Type A
14B	Prefab Hut	Curtilage Listed	Demolish*	Туре С
14C	Prefab Hut	Curtilage Listed	Demolish*	Type C
14D	Offices	Curtilage Listed	Demolish*	Type C
14E	Stable Block	Curtilage Listed Locally Listed	Demolish/ Alteration*	Type A
14F	Prefab Hut	Curtilage Listed	Demolish*	Туре С
14G	Guard Shelter	Conservation Area	Demolish*	Type C
15 Duc	hess of Kent Barracks			
15A	Offices	Hybrid Application	Demolish	Type C
15B	Barrack Accommodation Block	Hybrid Application	Demolish	Type C
15C	Garage	Hybrid Application	Demolish	Type C
15D	Offices	Hybrid Application	Demolish	Туре С
15E	Store	Hybrid Application	Demolish	Type C
15F	Garage	Hybrid Application	Demolish	Type C
15G	Officers Mess	Hybrid Application with Conservation Area	Demolish	Type C
15H	Garage	Hybrid Application	Demolish	Туре С
15I	Garages-Aldershot Headquarters Officers Mess	Conservation Area	Demolish*	Туре С
15J	Sleeping Quarters	Conservation Area	Demolish*	Туре С
15K	Sleeping Quarters and Stores	Conservation Area	Demolish*	Туре С
15L	Officers Mess	Conservation Area	Demolish*	Type C
15M	Stanhope House	Conservation Area	Demolish*	Type C
15N	Store	Conservation Area	Demolish*	Туре С
150	Store	Conservation Area	Demolish*	Туре С
16 McC	Grigor Barracks			
16A	Guard/Ambulance Station	Conservation Area	Demolish*	Type A
16B	Barrack Block B	Conservation Area Locally Listed	Retain	Туре В
16C	Barrack Block C	Conservation Area Locally Listed	Retain	Туре В
16D	Barrack Block D	Conservation Area	Demolish*	Туре А
16E	Rank and File Kitchen	Conservation Area	Demolish*	Туре С
16F	RAMC Regimental Office/Clinic	Conservation Area	Demolish*	Туре В
16G	Dist Sub-station	Conservation Area	Demolish*	Туре С
16H	Unknown	Conservation Area	Demolish*	Туре С
16I	Guard Shelter	Conservation Area	Demolish*	Туре С
101	hridge House			
17 Can	ibiluge libuse			
	Cambridge House	Curtilage Listed Locally Listed	Retain	Туре В
17 Can			Retain Retain	Type B Type B





# LEVEL OF RECORDING REQUIRED FOR HERITAGE ASSETS (Continued...)

17D	Annexe Block B	Curtilage Listed	Demolish*	Type C
	lichael's House and Annexe	la a s	I	
18A	St. Michael's House	Curtilage Listed Locally Listed	Retain	Туре В
18B	St. Michael's House Annexe	Curtilage Listed	Demolish*	Type C
Buildin	gs West of Cambridge Military Hospital			
19	Water Tower	Curtilage Listed Locally Listed	Retain	Туре В
20	Gunhill House	Curtilage Listed Locally Listed	Retain	Туре В
Building	gs South of Cambridge Military Hospital	1		
21A	Oil Tank	Curtilage Listed	Demolish*	Type C
21B	Nieve, Neville & Waterloo Lodges	Curtilage Listed	Demolish*	Type A
21C	Medical Distribution Centre, Spider Building	Curtilage Listed	Demolish*	Туре С
21D	Gymnasium/store	Curtilage Listed	Demolish*	Type A
22	New Leishman Laboratory	Curtilage Listed	Demolish*	Туре В
23	Mortuary	Curtilage Listed	Demolish*	Type A
Building	gs East of Cambridge Military Hospital			
24A	Eye and Dental Clinic	Curtilage Listed	Demolish*	Type C
24B	Laundry with incinerator	Curtilage Listed	Demolish*	Туре В
25	Leishman Pathology Laboratory	Curtilage Listed	Demolish*	Туре В
26	Louise Margaret Hospital	Curtilage Listed Locally Listed	Retain	Туре В
27	Nurses Residence	Curtilage Listed Locally Listed	Retain	Туре В
28 Man	dora Officers Mess and adjacent building			
28A	Derelict Building	Conservation Area	Demolish*	Type C
28B	Mandora Officers Mess	Conservation Area Locally Listed	Retain	Туре В
28C	Dist Sub-station	Conservation Area	Demolish*	Туре С
28D	Derelict building	Conservation Area	Demolish*	Type C
28E	F Spider Building	Conservation Area	Demolish*	Type C
28F	Elizabeth House	Conservation Area	Demolish*	Type C
29 Arm	y Vocational Training centre (Re-settlen	nent Centre)		
29A	AVTC Worskhop	Conservation Area	Demolish*	Туре С
29B	Ladies and Gents WC	Conservation Area	Demolish*	Type C
29C	Examination/Classroom Block	Conservation Area	Demolish*	Type C
29D	Guard Room	Conservation Area	Demolish*	Type C
29E	AVTC Workshop/Classroom	Conservation Area	Demolish*	Type C
29F	Signalling School (AVTC Classroom)	Conservation Area Locally Listed	Demolish/ Alteration*	Туре В
29G	Store	Conservation Area	Demolish*	Туре С
29H	AVTC Classroom	Conservation Area	Demolish*	Туре С
29I	Store - Former Vaccine Institute Slaughter House/Calf Isolation Stable	Conservation Area, Curtilage Listed & Locally Listed	Demolish*	Type A
29J	Male and Female Toilets	Conservation Area, Curtilage Listed & Locally Listed	Demolish*	Туре С
29K	AVTC Classroom	Conservation Area	Demolish*	Туре С
29L	AVTC Classroom	Conservation Area	Demolish*	Туре С
29M	AVTC Classroom	Conservation Area	Demolish*	Туре С
29N	AVTC Classroom	Conservation Area	Demolish*	Туре С
290	AVTC Classroom	Conservation Area	Demolish*	Туре С
29P	AVTC Classroom	Conservation Area	Demolish*	Туре С
29Q	AVTC Classroom	Conservation Area	Demolish*	Type C
29R	AVTC Store	Conservation Area	Demolish*	Type C
29S	AVTC Garages	Conservation Area	Demolish*	Type C
		+	+	

30A	Kennels/Dog Kitchen/Former Forge	Curtilage Listed	Demolish*	Type A
		Locally Listed		**
30B	Kennels	Curtilage Listed Locally Listed	Demolish*	Type A
30C	Kennels	Curtilage Listed Locally Listed	Demolish*	Type A
30D	Vets Hospital/Vaccine Institute	Curtilage Listed Locally Listed	Demolish*	Type A
30E	Boiler House/Former House	Curtilage Listed Locally Listed	Demolish*	Туре С
30F	Store	Curtilage Listed Locally Listed	Demolish*	Туре С
31 Bull	er Barracks	<u>,                                      </u>		·
31A	Warrant Officers Mess	Hybrid Application	Demolish	Туре С
31B	Garage	Hybrid Application	Demolish	Туре С
31C	Office	Hybrid Application	Demolish	Туре С
31D	Office	Hybrid Application	Demolish	Type C
31E	Barrack Sleeping Accommodation	Hybrid Application	Demolish	Type C
31F	Barrack Sleeping Accommodation	Hybrid Application	Demolish	Type C
31G	Defence Mail Centre	Hybrid Application	Demolish	Type C
31H	Military Police Station	Hybrid Application	Demolish	Type C
31I	Unknown	Hybrid Application	Demolish	Type C
31J	Storage & Substation	Hybrid Application	Demolish	Type C
31K	Offices	Hybrid Application	Demolish	Type C
31L	Offices	Hybrid Application	Demolish	Type C
31M	Offices	Hybrid Application	Demolish	Type C
31N	Offices	Hybrid Application	Demolish	Type C
310	Storage	Hybrid Application	Demolish	Type C
31P	RE TA + Residential		Demolish	Type C
		Hybrid Application	Demolish	/ 1
31Q	Barrack Sleeping Accommodation	Hybrid Application	Demolish	Type C
31R	Barrack Sleeping Accommodation	Hybrid Application		Type C
31S	Barrack Sleeping Accommodation	Hybrid Application	Demolish	Type C
31T	Barrack Sleeping Accommodation	Hybrid Application	Demolish	Type C
31U	Storage	Hybrid Application	Demolish	Type C
31V	Store	Hybrid Application	Demolish	Type C
31W	Store	Hybrid Application	Demolish	Type C
31X	Waste Oil Store	Hybrid Application	Demolish	Type C
	er Barracks - Sports Centre			
32A	Office Building	Hybrid Application	Demolish	Type C
32B	Stores/Garages	Hybrid Application	Demolish	Type C
	eants Mess			
33A	Unknown	Hybrid Application	Demolish	Type C
33B	Sergeants Mess	Hybrid Application	Demolish	Туре С
33C	Unknown	Hybrid Application	Demolish	Type C
34 Clay	rton Barracks			
34A	Barrack Block	Hybrid Application	Demolish	Туре С
34B	Barrack Block	Hybrid Application	Retain	Туре С
34C	Barrack Block	Hybrid Application	Retain	Туре С
34D	Barrack Block	Hybrid Application	Retain	Туре С
34E	Plant Room	Hybrid Application	Demolish	Туре С
34F	Plant Room	Hybrid Application	Demolish	Type C
34G	Electric Sub Station	Hybrid Application	Demolish	Type C
34H	Barrack Block	Hybrid Application	Demolish	Type C
34I	Barrack Block	Hybrid Application	Demolish	Type C
34J	Barrack Quarters/Classrooms	Hybrid Application	Demolish	Type C
	Barrack Quarters/Classrooms	Hybrid Application	Demolish	Type C
34K				
	Clayton Club	Hybrid Annlication	Demonso	
34L	Clayton Club  Barrack Quarters / Classrooms	Hybrid Application	Demolish	Type C
34K 34L 34M 34N	Clayton Club  Barrack Quarters / Classrooms  RQMS Garrison Transit Co.	Hybrid Application Hybrid Application Hybrid Application	Demolish  Demolish	Type C Type C

34P	Barrack Block	Hybrid Application	Demolish	Type C
34Q	Unknown	Hybrid Application	Demolish	Туре С
35 ABI	RO Site			
35A	Signal Regiment-Workshop & Offices	Hybrid Application	Demolish	Type C
35B	Store	Hybrid Application	Demolish	Туре С
35C	Unknown	Hybrid Application	Demolish	Type C
35D	Building 10 – West Workshop	Hybrid Application	Demolish	Туре С
35E	Latrines – Pump House	Hybrid Application	Demolish	Туре С
35F	Building 13 - Workshop/Museum	Hybrid Application	Demolish	Туре С
35G	Building 14 - Electricians / Battery	Hybrid Application	Demolish	Туре С
35H	Boiler House	Hybrid Application	Demolish	Туре С
35I	Store	Hybrid Application	Demolish	Туре С
35J	Air Training Corps Headquarters	Hybrid Application	Demolish	Туре С
35K	Store	Hybrid Application	Demolish	Туре С
35L	Unknown	Hybrid Application	Demolish	Туре С
35M	Unknown	Hybrid Application	Demolish	Туре С
35N	Unknown	Hybrid Application	Demolish	Type C
36 Pars	sons Barracks			
36A	Army Magazine & Recruiting Office	Hybrid Application	Demolish	Туре С
36B	Brigade Recruiting Team South East	Hybrid Application	Demolish	Туре С
36C	Offices, Lab & Refrigerated Store	Hybrid Application	Demolish	Туре С
36D	Mess	Hybrid Application	Demolish	Туре С
36E	Mess	Hybrid Application	Demolish	Туре С
36F	Store	Hybrid Application	Demolish	Туре С
36G	Mess/Accommodation Building	Hybrid Application	Demolish	Type C

Mon	uments & Other Assets			
M1	Balloon School Memorial	Listed Building (Grade II)	Retain and Relocate within Browning Development Zone	Туре В
M2	Tumulus	N/A	Retain in situ	Туре С
М3	Cammell Memorial	Listed Building (Grade II)	Retain in situ	Туре В
M4	Montgomery Memorial	Hybrid Application	Retain and Relocate within Montgomery Lines	Type C
M5	Beresford Memorial	Listed Building (Grade II)	Retain in situ	Туре В
M6	IRA Bomb Victims Memorial	Locally Listed	Retain in situ	Туре В
M7	2 <sup>nd</sup> Division World War One Memorial	Listed Building (Grade II)	Retain in situ	Туре В
M8	Ramsden Garden Wall Memorial	Listed Building (Grade II)	Retain and relocate within Montgomery Lines	Туре В
М9	Royal Medical Corps Boer War Memorial	Listed Building (Grade II)	Retain in situ	Туре В
M10	8 <sup>th</sup> Division World War One Memorial	Listed Building (Grade II)	Retain in situ	Туре В
M11	Royal Army Service Corps Memorial Arch	Listed Building (Grade II)	Retain and Relocate within Conservation Area	Туре В
M12	Pediment Sculpture	Listed Building (Grade II)	Relocate - Permission already received for relocation to St. Omer Barracks	Туре В
M13	Gordon Oak Tree	Hybrid Application	Retain in situ	Туре С
M14	Bill Mitchell Wall Sculpture	Hybrid Application	Retain and Relocate within Conservation Area	Туре В
M15	Marina Officer's Mess Mosaic	Hybrid Application	Retain and Relocate within Conservation Area	Туре С

NOTE: The demolition of buildings located within the Conservation Area will be subject to Conservation Area Approval. The demolition of buildings located within the curtilage of a listed building will subject to Listed Building Consent. All such

 $The \ Hybrid \ Planning \ application \ is \ submitted \ with \ a \ Conservation \ Area \ application \ for \ the \ demolition \ of \ 15G \ Officers \ Mess$ which is located in a Conservation Area within the Stanhope Lines West Development Zone.







