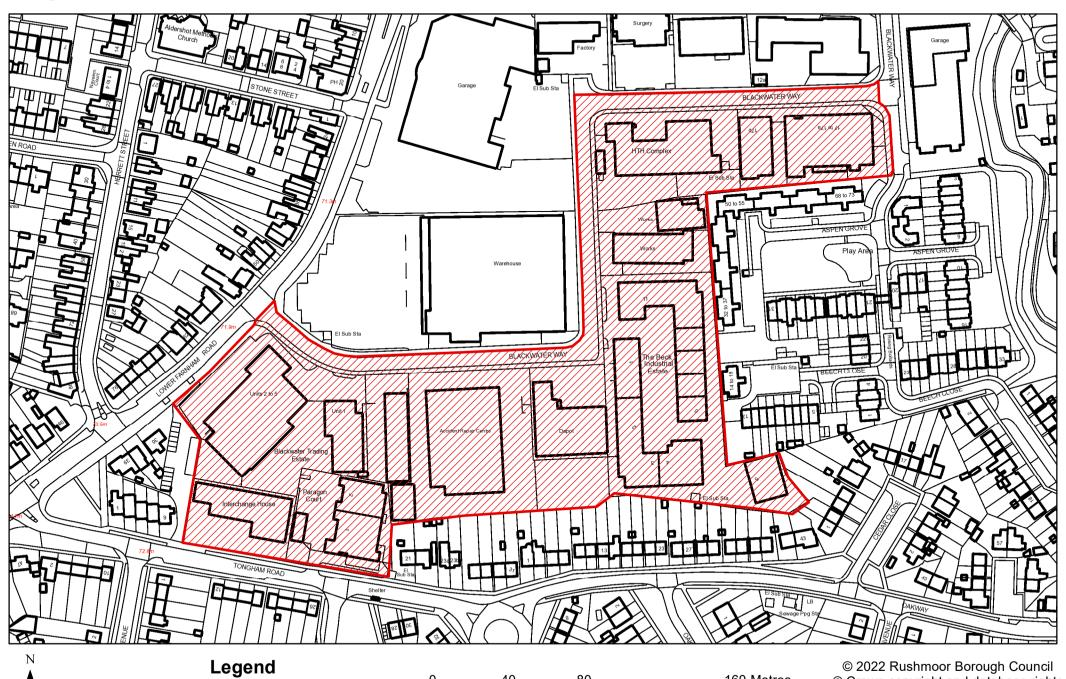
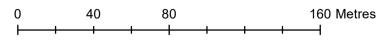


Blackwater Trading Estate





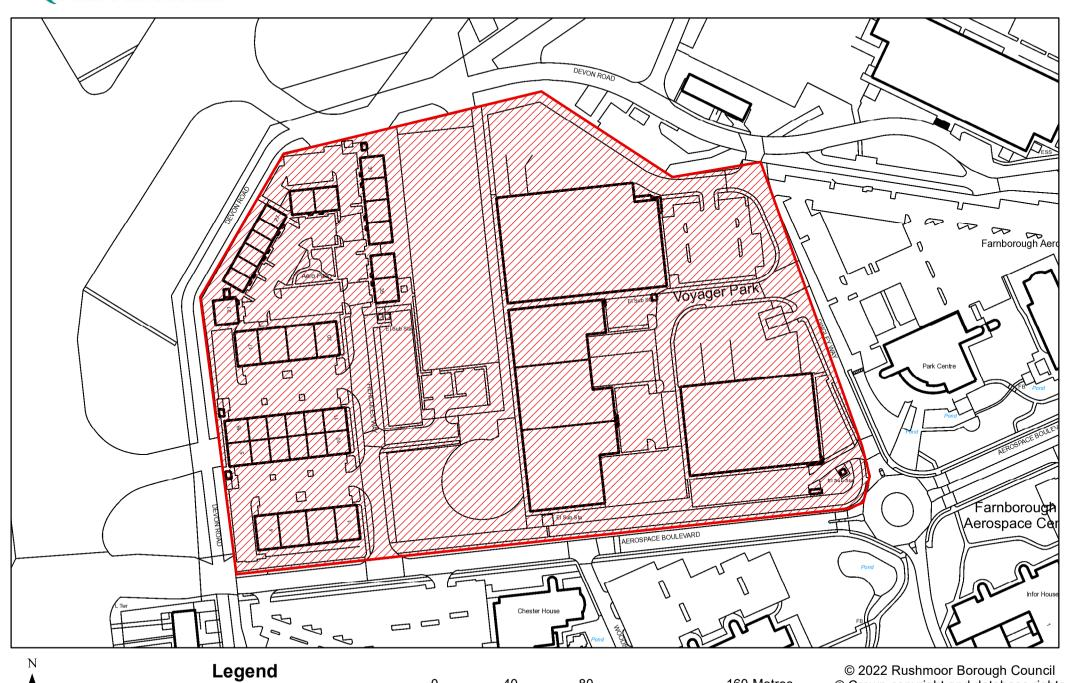




© 2022 Rushmoor Borough Council © Crown copyright and database rights 2022 Ordnance Survey 100024264



Civil Enclave



40

Area to which Article 4 Direction applies

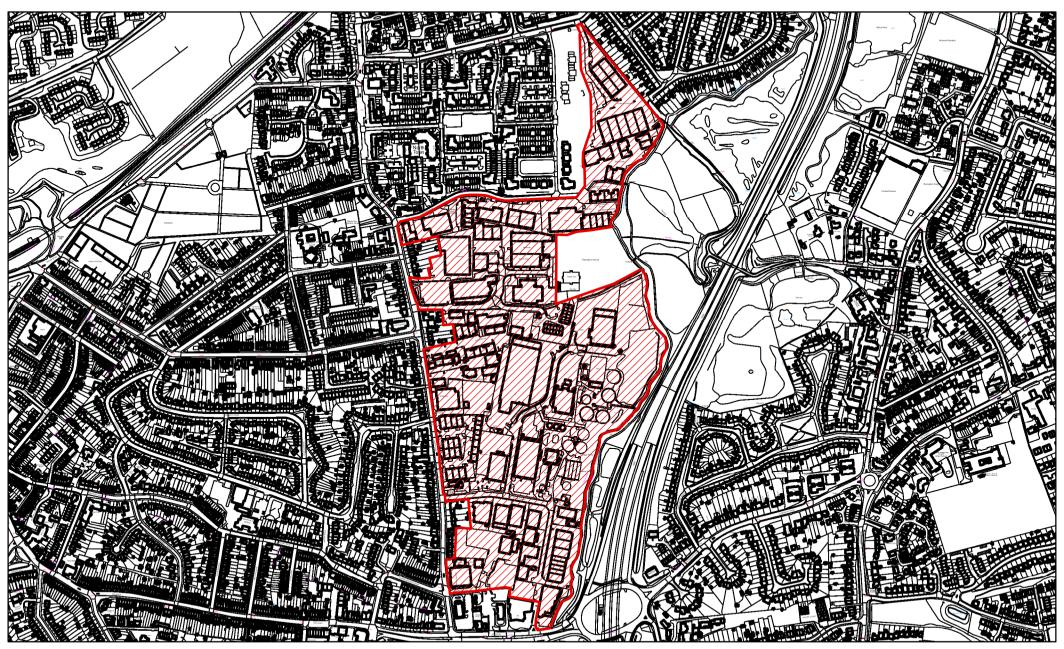
80

160 Metres

© Crown copyright and database rights



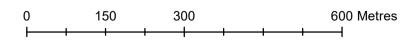
East Aldershot Industrial Cluster





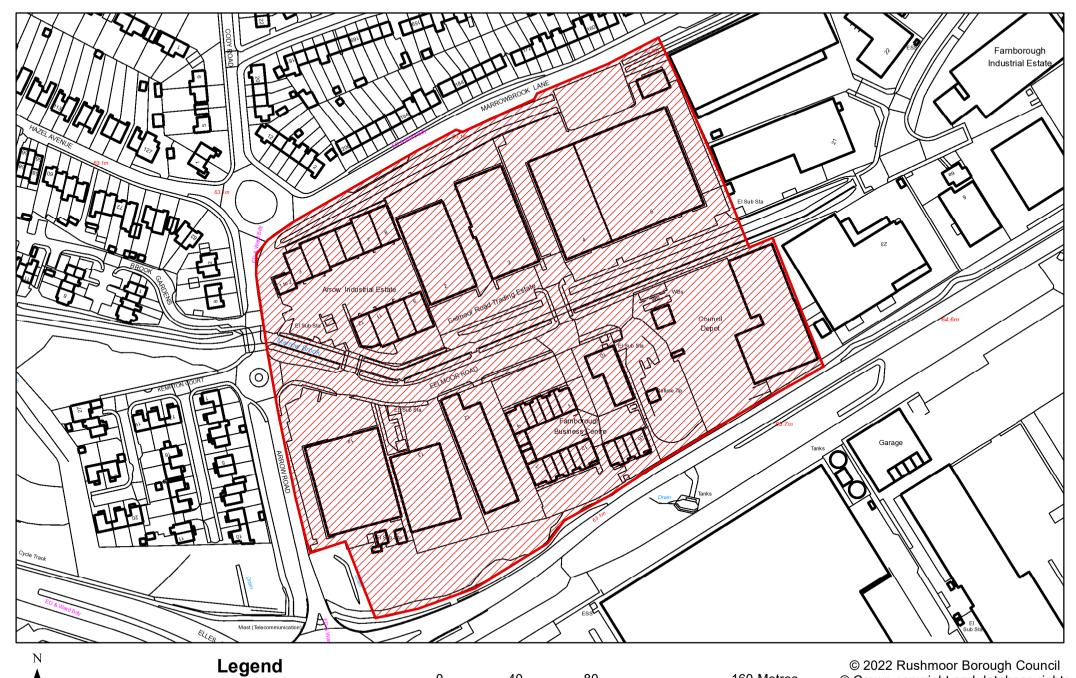








Eelmoor Road



40

Area to which Article 4 Direction applies

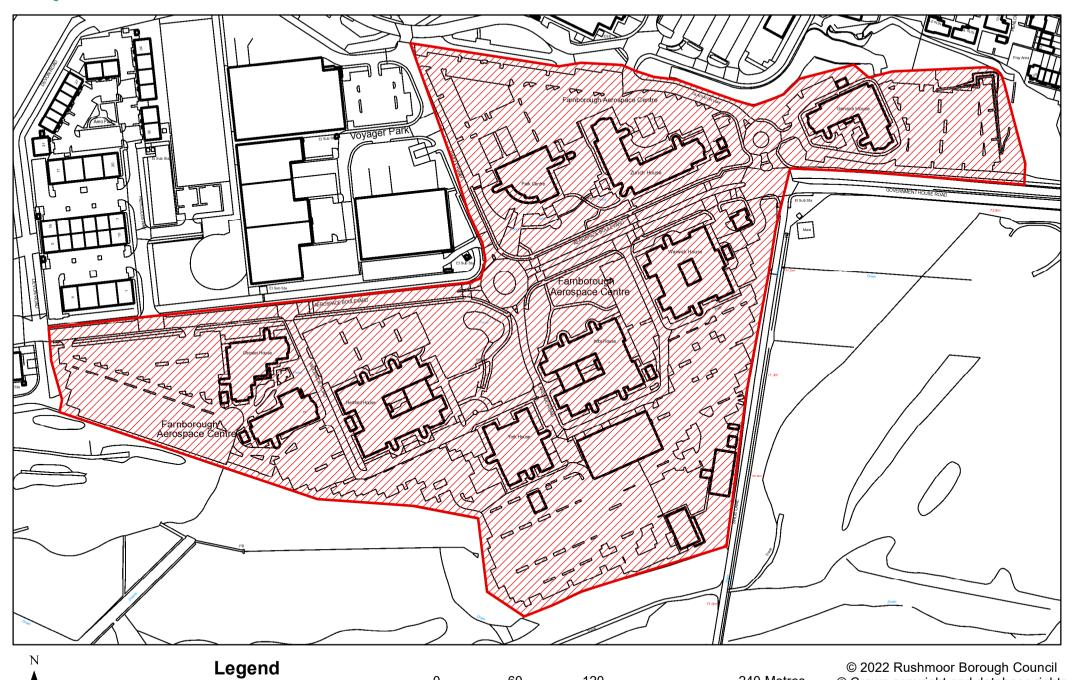
80

160 Metres

© Crown copyright and database rights



Farnborough Aerospace Park



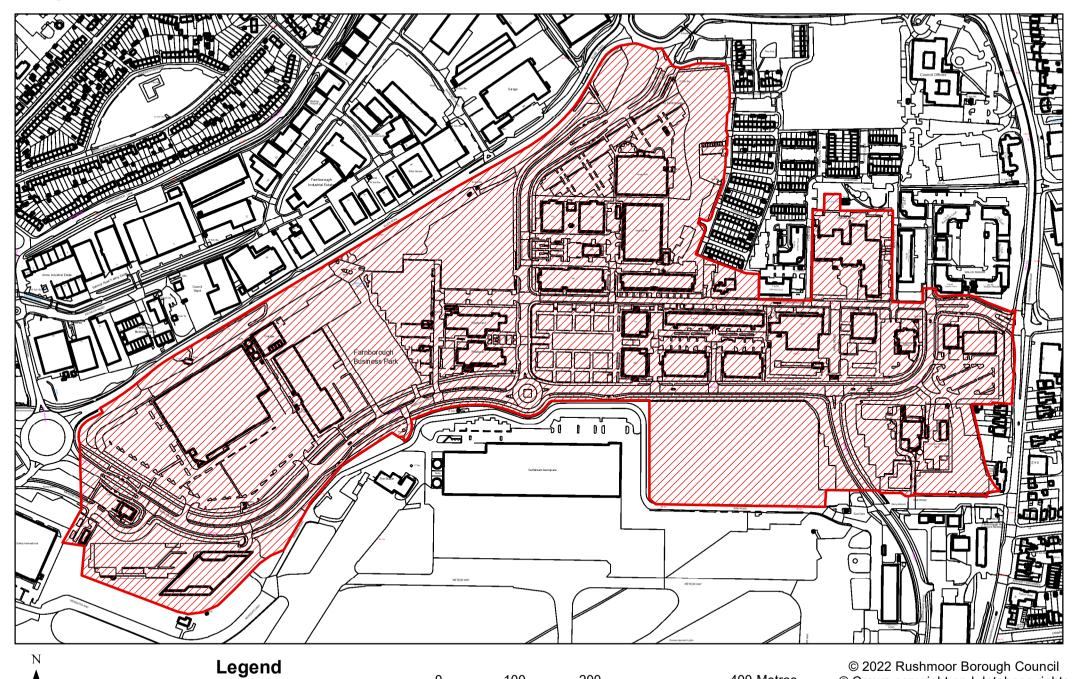
120

240 Metres

© Crown copyright and database rights



Farnborough Business Park



100

Area to which Article 4 Direction applies

200

400 Metres

© Crown copyright and database rights



Frimley Business Park



50

Area to which Article 4 Direction applies

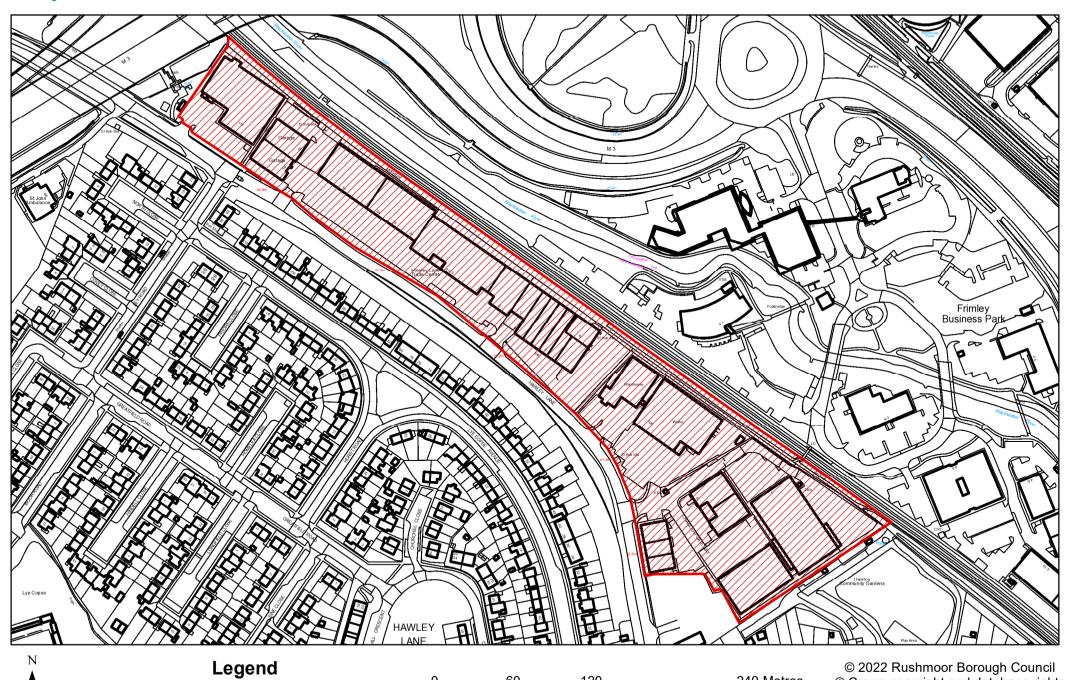
100

200 Metres

© Crown copyright and database rights



Hawley Lane East



120

240 Metres

© Crown copyright and database rights



Invincible Road Industrial Estate



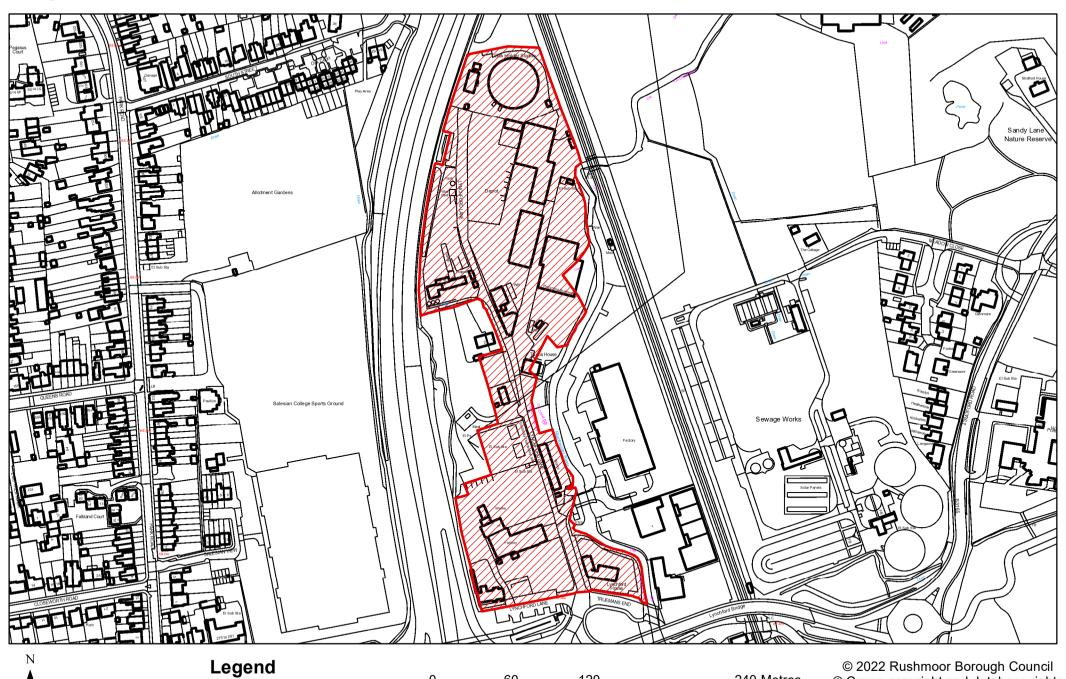
140

280 Metres

© Crown copyright and database rights



Lynchford Lane



60

Area to which Article 4 Direction applies

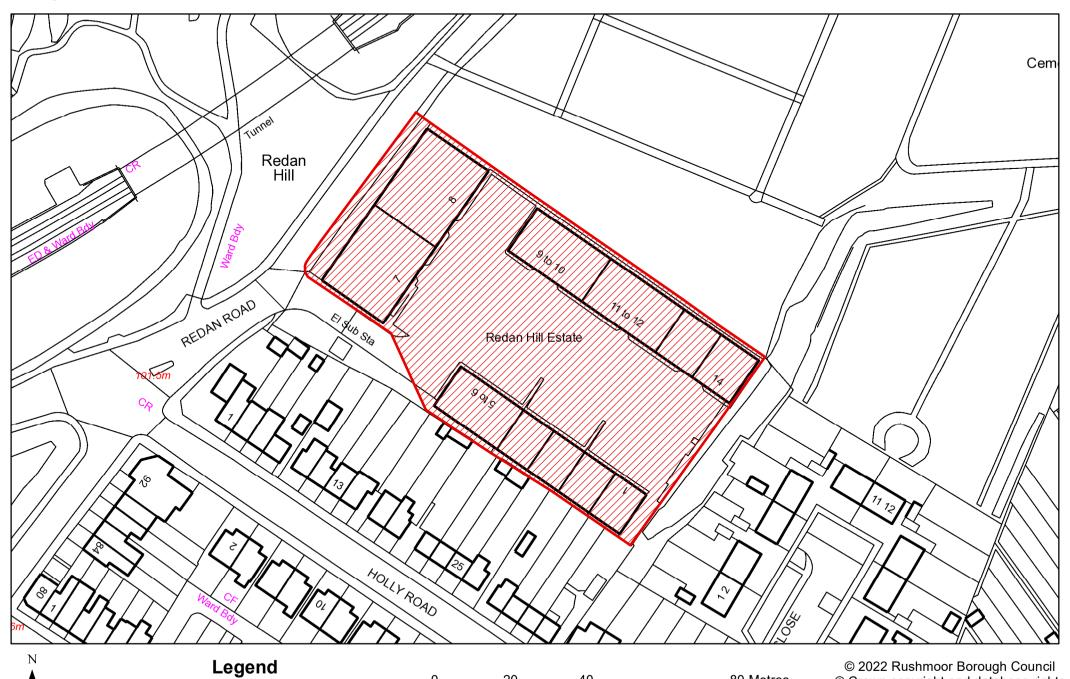
120

240 Metres

© Crown copyright and database rights



Redan Road Industrial Estate

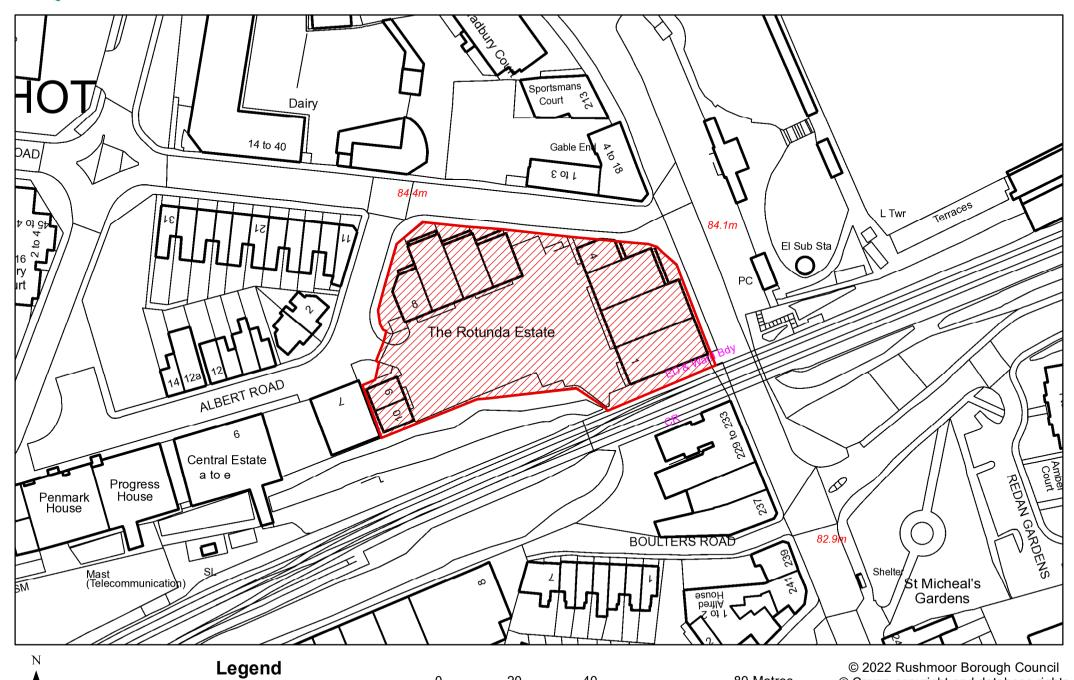


40

80 Metres

© Crown copyright and database rights

Rotunda Estate



20

Area to which Article 4 Direction applies

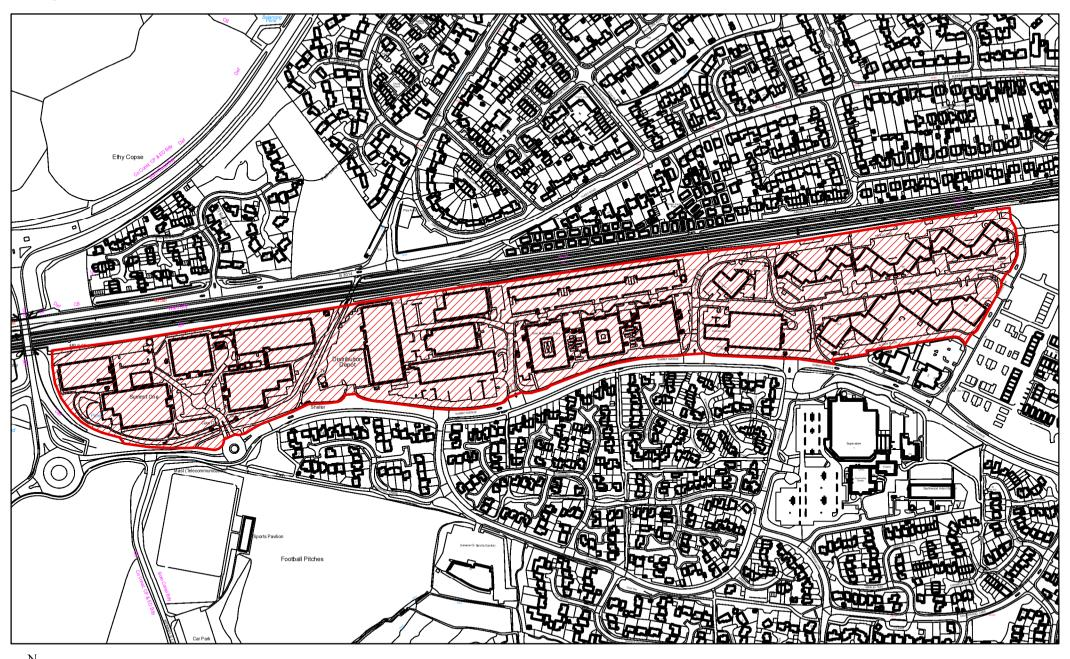
40

80 Metres

© Crown copyright and database rights

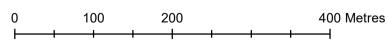


Southwood Business Park





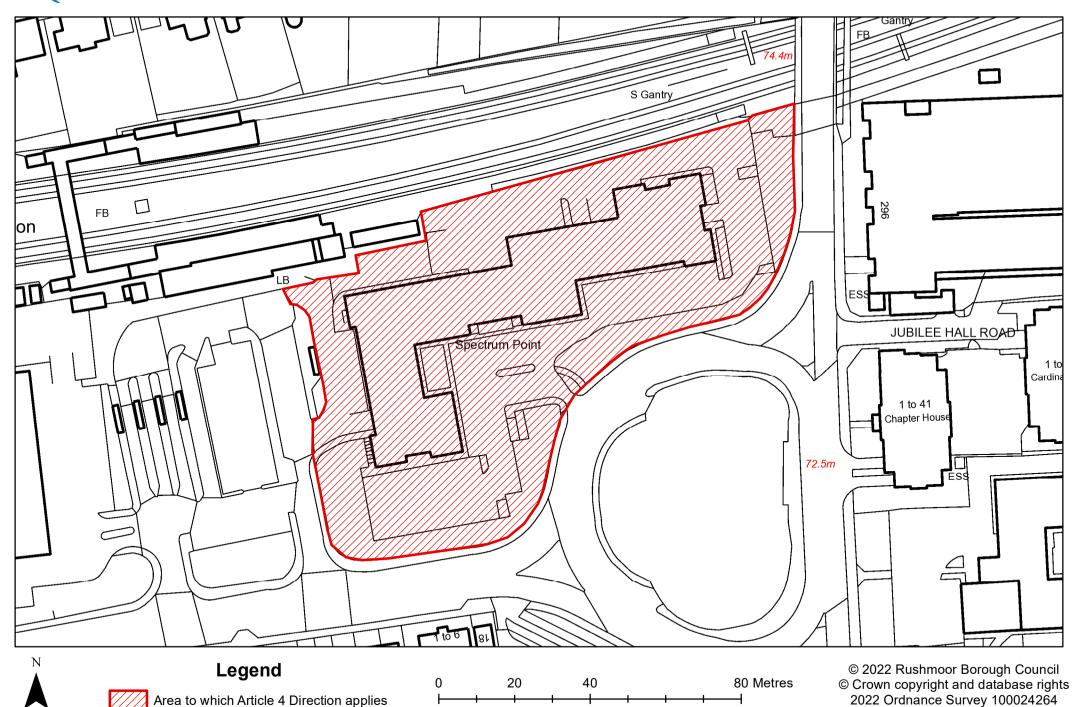




© 2022 Rushmoor Borough Council © Crown copyright and database rights 2022 Ordnance Survey 100024264

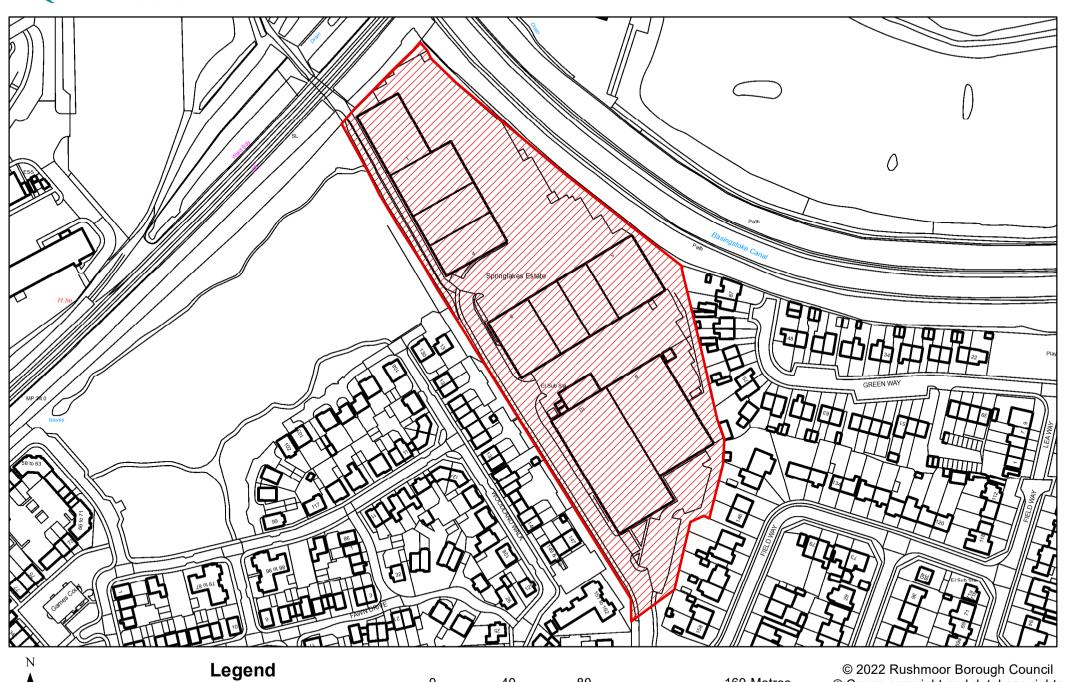
RUSHMOOR BOROUGH COUNCIL

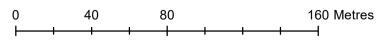
Spectrum Point





Springlakes





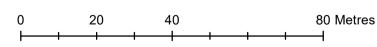


Wyndham Street



À





© 2022 Rushmoor Borough Council © Crown copyright and database rights 2022 Ordnance Survey 100024264