

Legend



IMPROVED FOOTPATH THROUGH SANGS



FORMAL PEDESTRIAN ROAD CROSSING TO SANGS



EXISTING CYCLE CROSSING POINTS



IMPROVED ACCESS POINT FOR SANGS



PROPOSED PEDESTRIAN CROSSING LOCATIONS



EXISTING PEDESTRIAN CROSSING LOCATIONS

Overlay of detailed SANG proposals with Green Infrastructure across the site



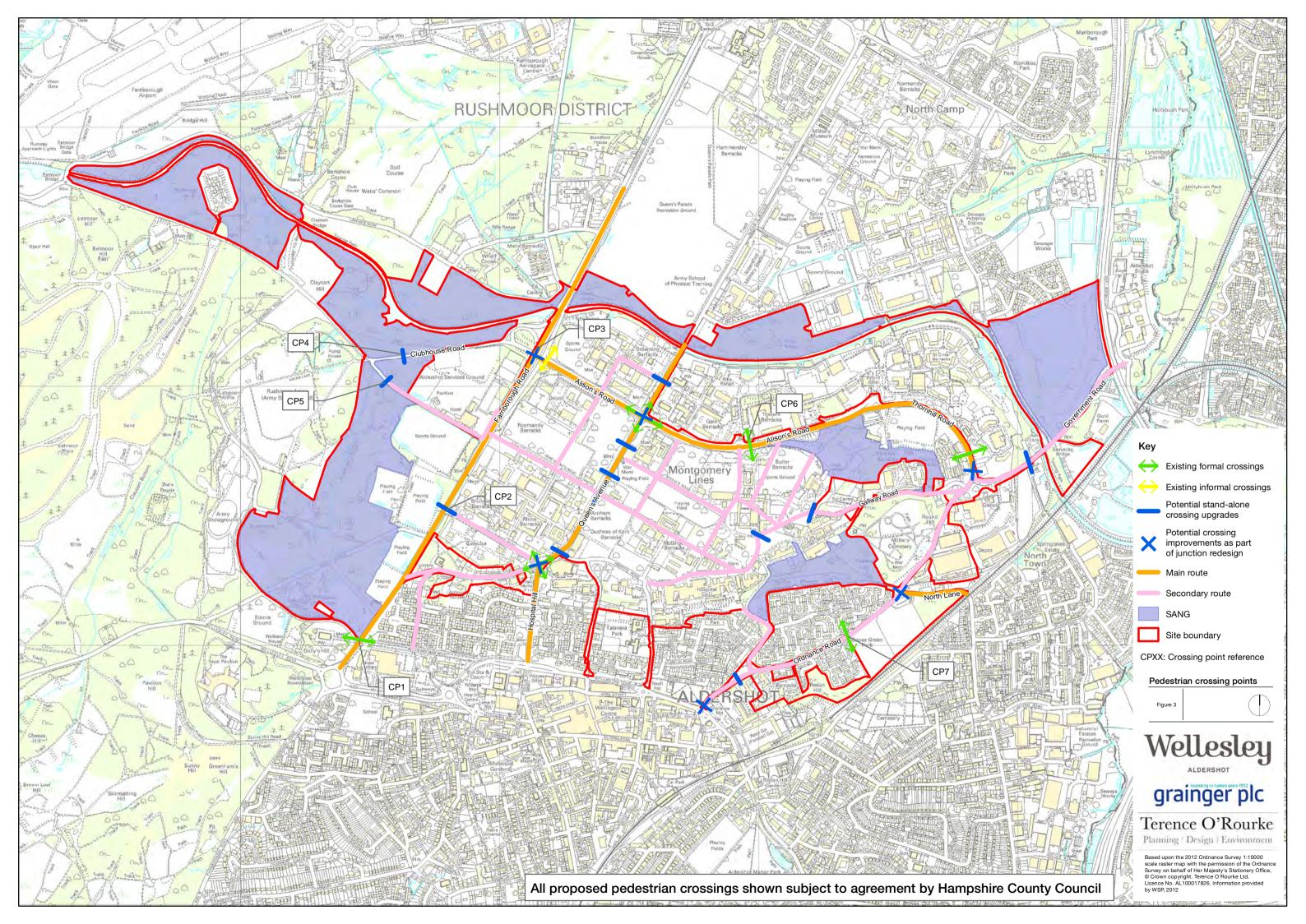


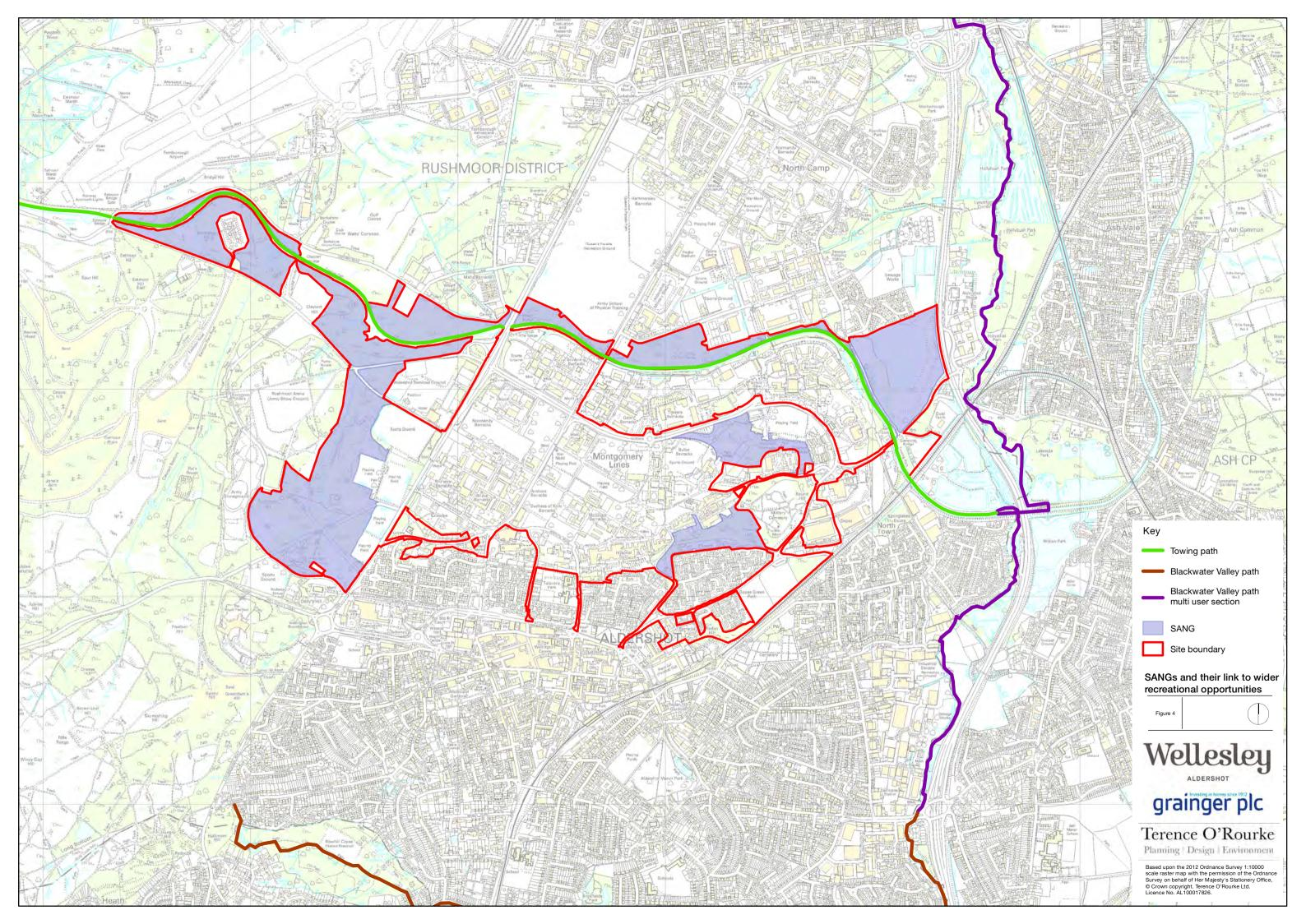


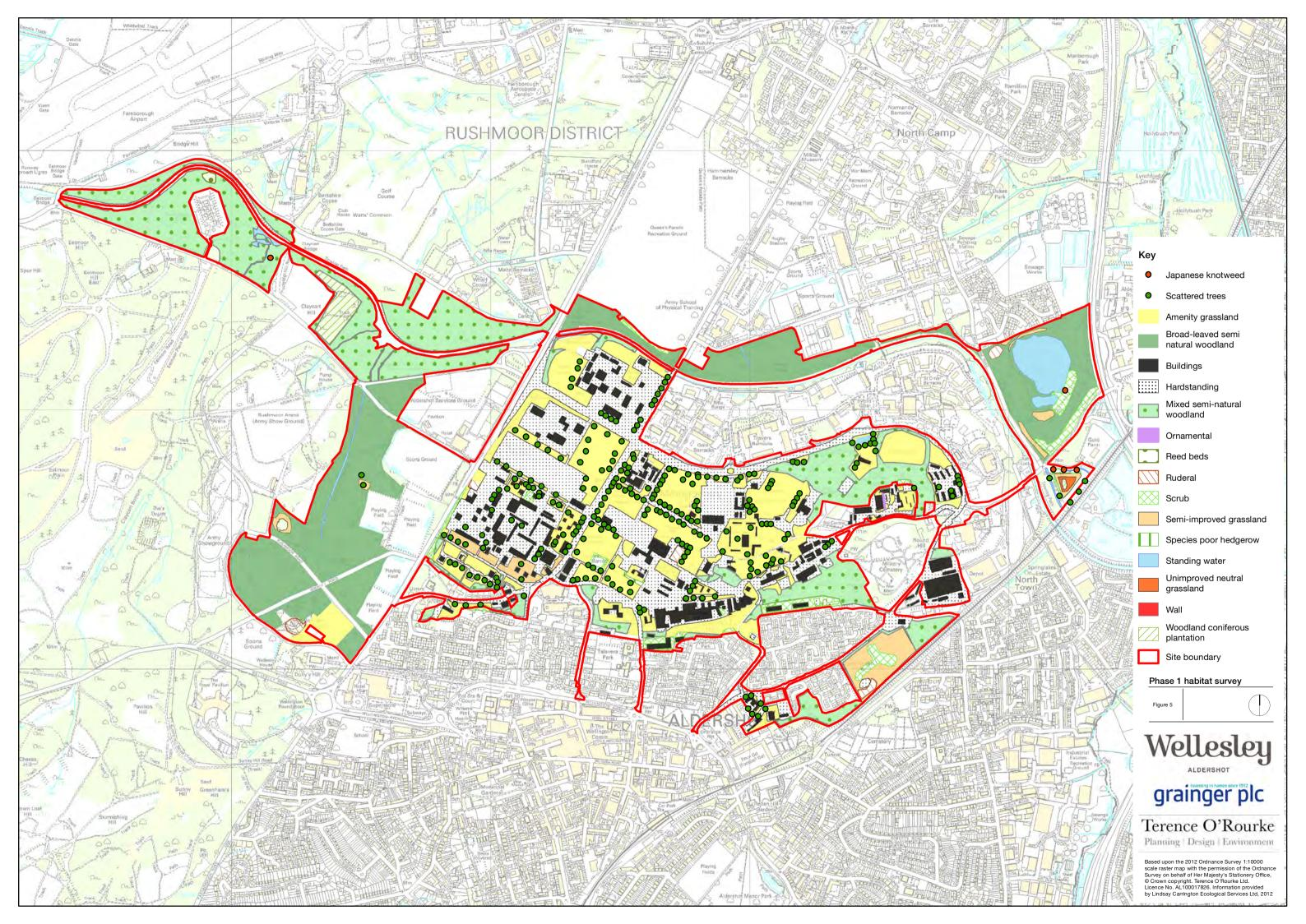
grainger plc

Terence O'Rourke Planning | Design | Environment

Plan provided by Capita Symonds Ordnance Survey © Crown copyright. Adam Architecture Licence No. 100025905.











SCP1 Legend



Shrub & Hedgerow Planting



Rolled Type 1 Surfacing



Proposed Tree



Existing Tree

Wellesley SANG: Rushmoor Bottom car park

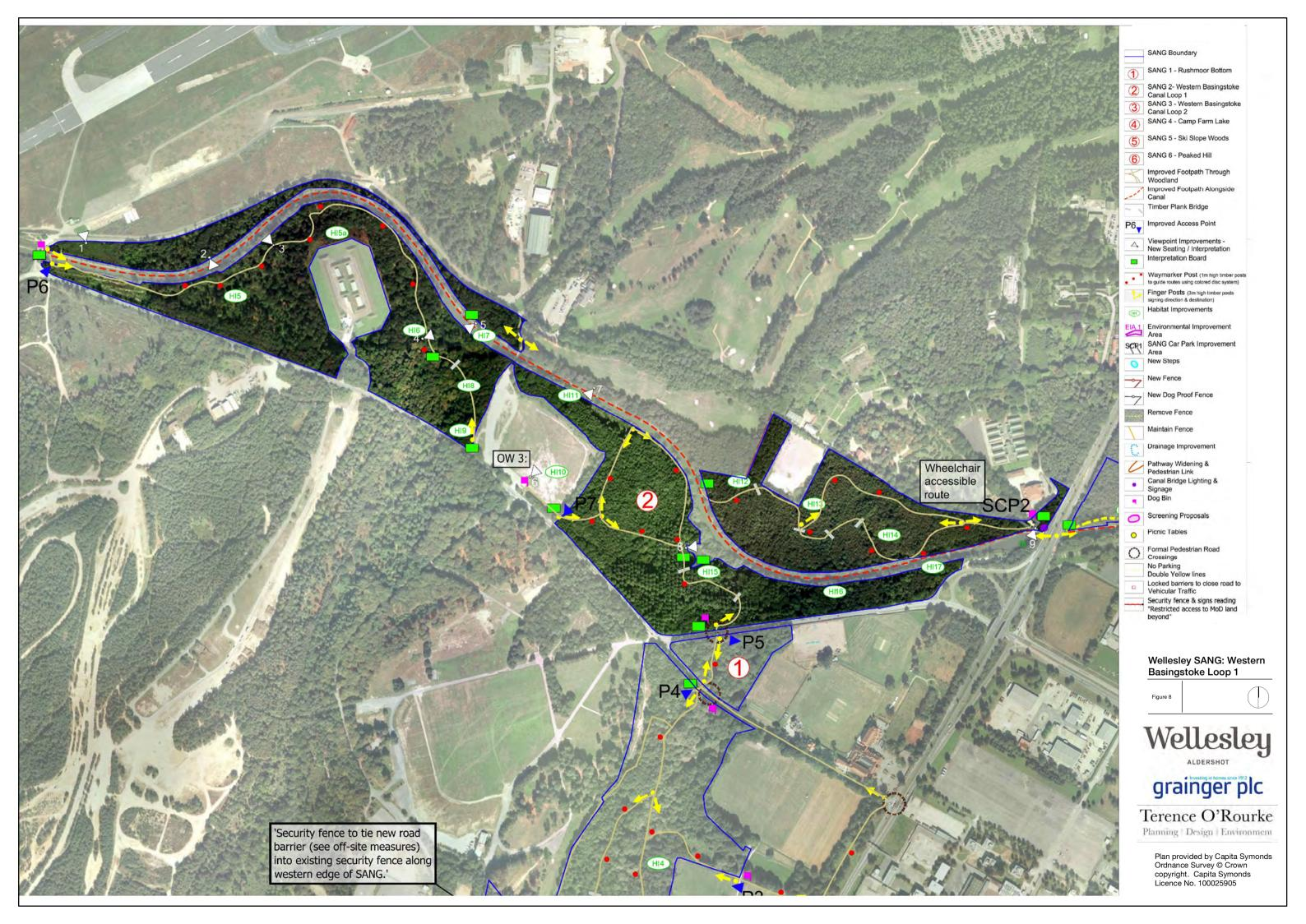




Wellesley

grainger plc

Terence O'Rourke





SCP3 Legend

F

Rolled Type 1 Surfacing



Gravel Surfacing



Existing Tree

Wellesley SANG: car park at eastern end of Western Basingstoke Loop 1

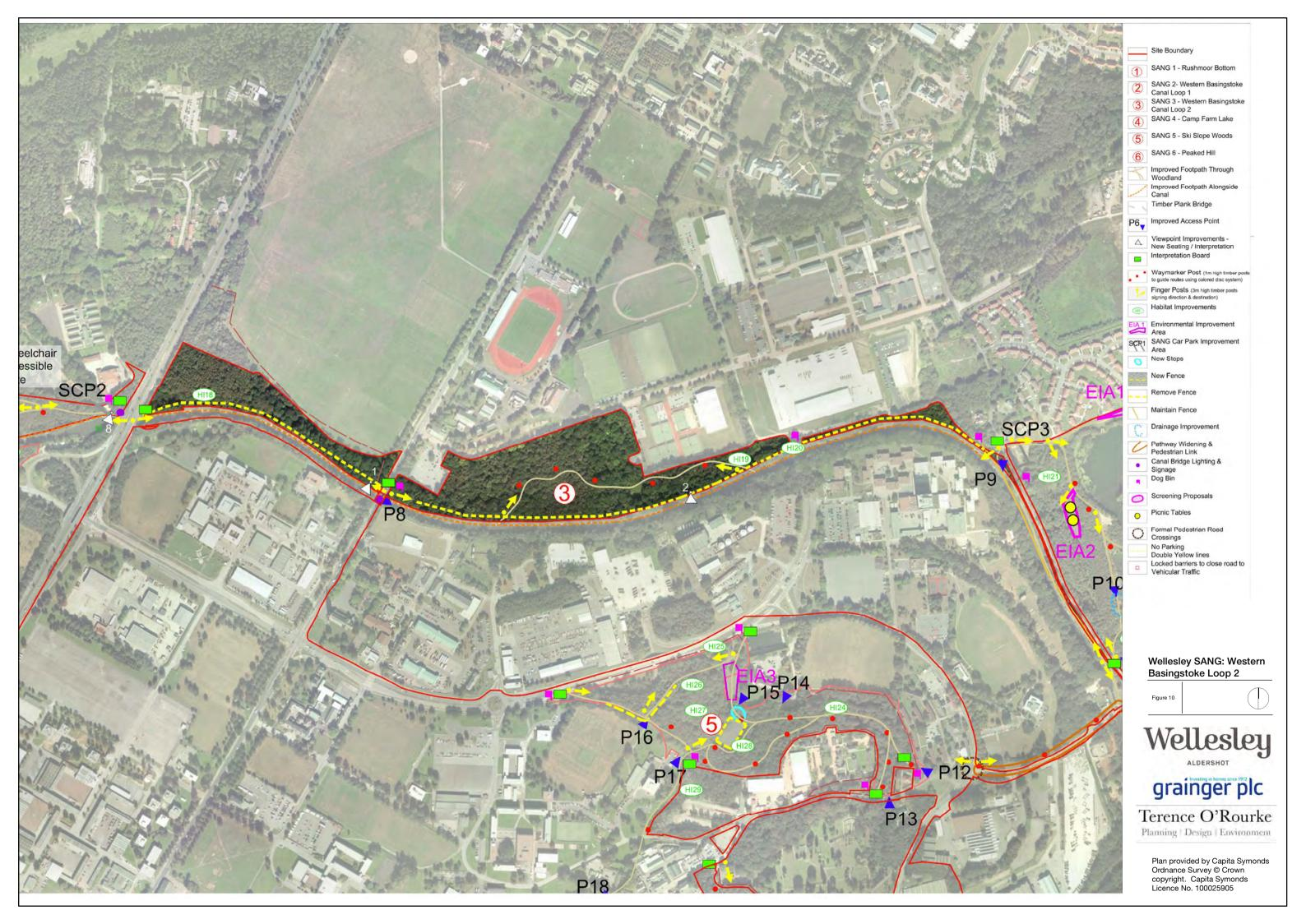
Figure 9

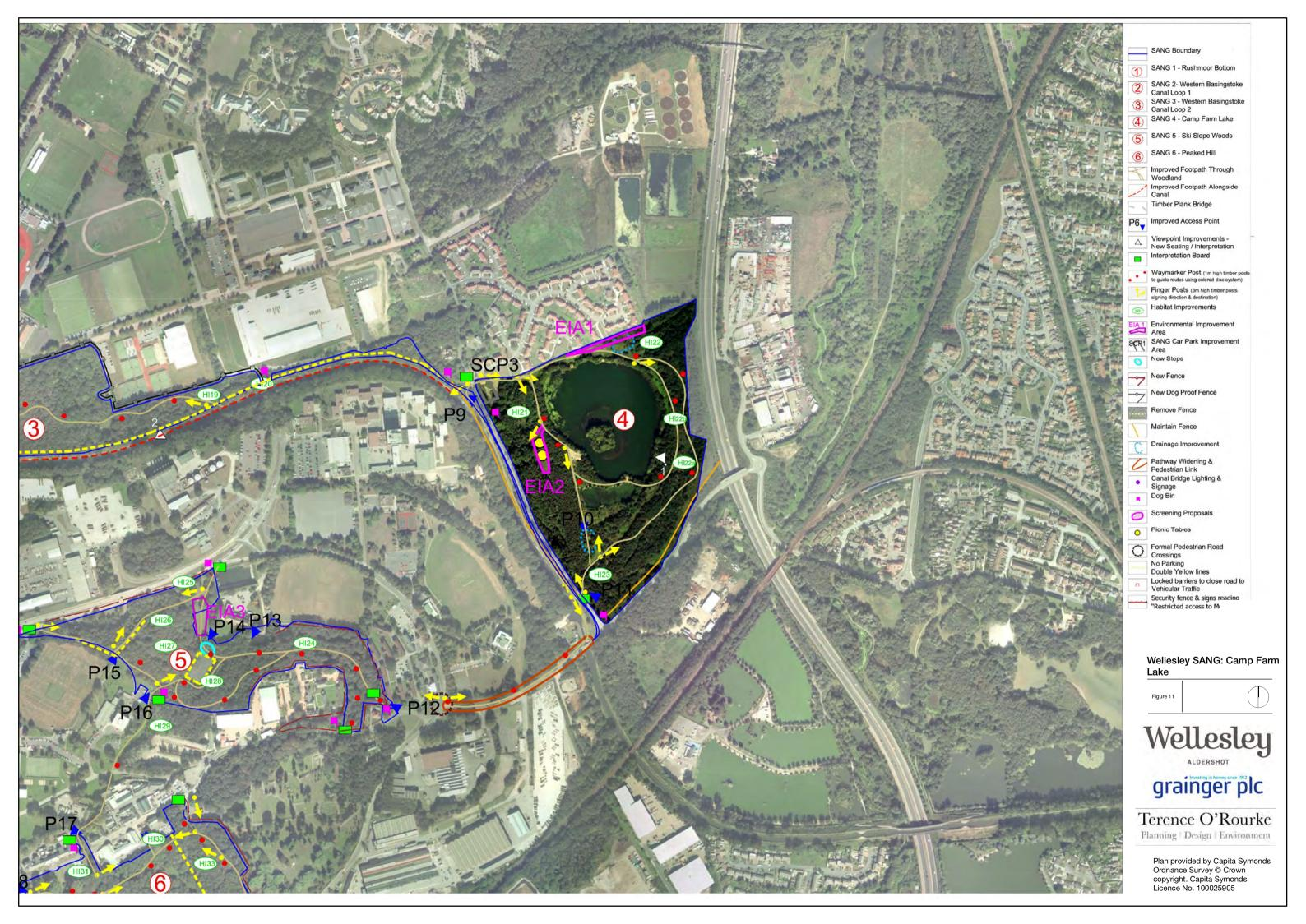


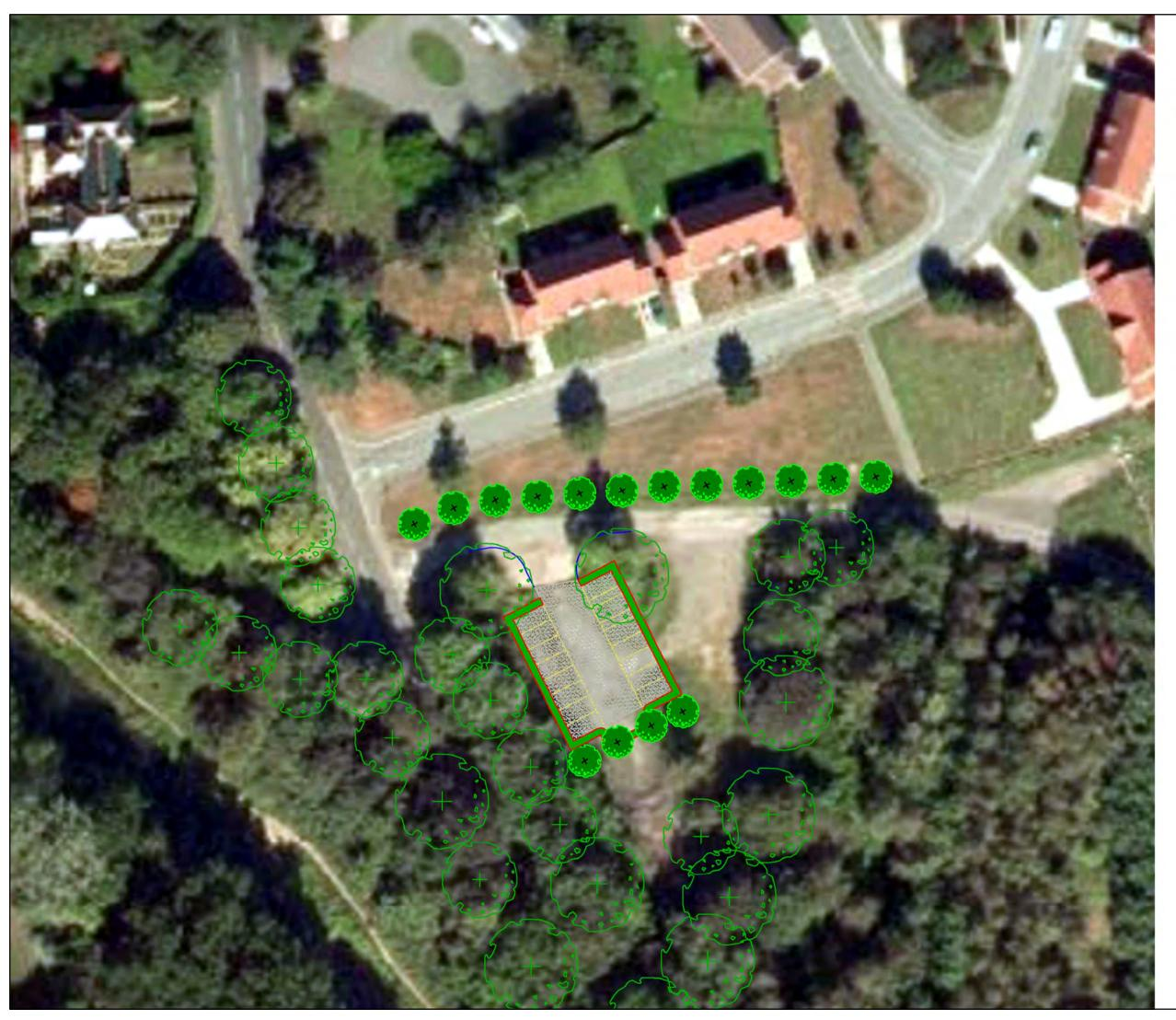
Wellesley

grainger plc

Terence O'Rourke
Planning | Design | Environment







SCP4 Legend



Shrub & Hedgerow Planting



Rolled Type 1 Surfacing



Proposed Tree



Existing Tree

Wellesley SANG: Camp Farm Lake car park

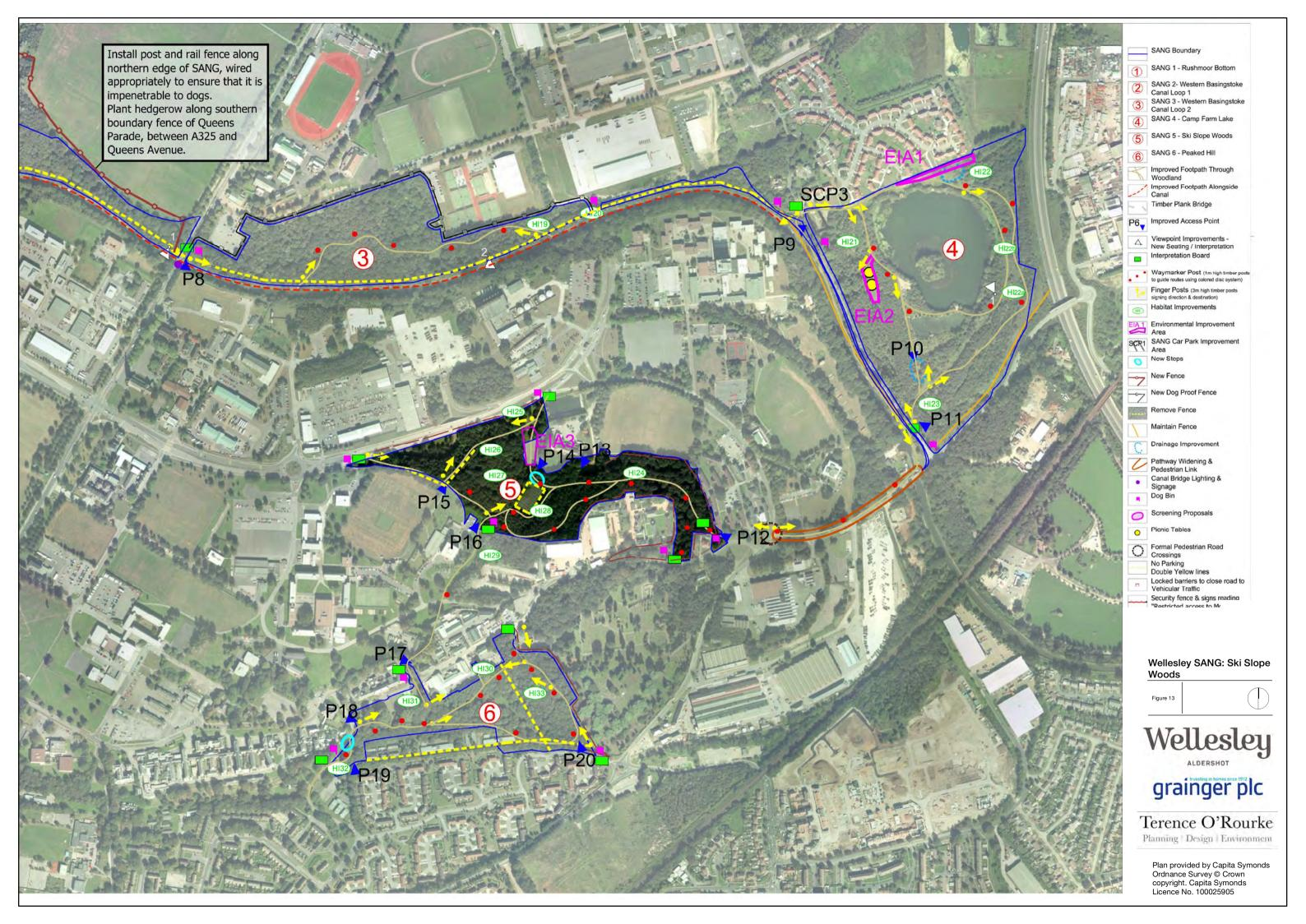


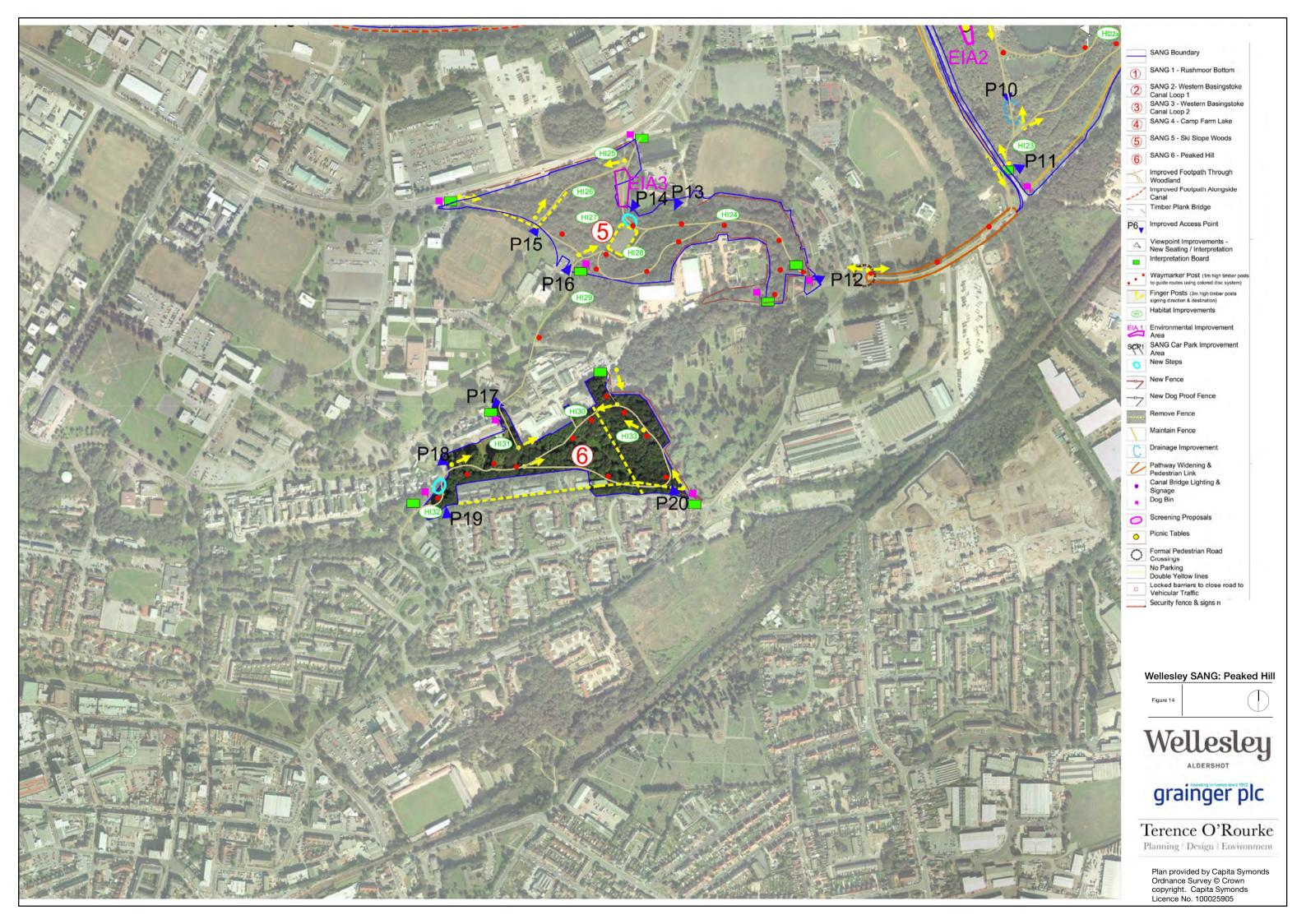


Wellesley

grainger plc

Terence O'Rourke









SCP1 Legend



Shrub & Hedgerow Planting



Rolled Type 1 Surfacing



Proposed Tree



Existing Tree

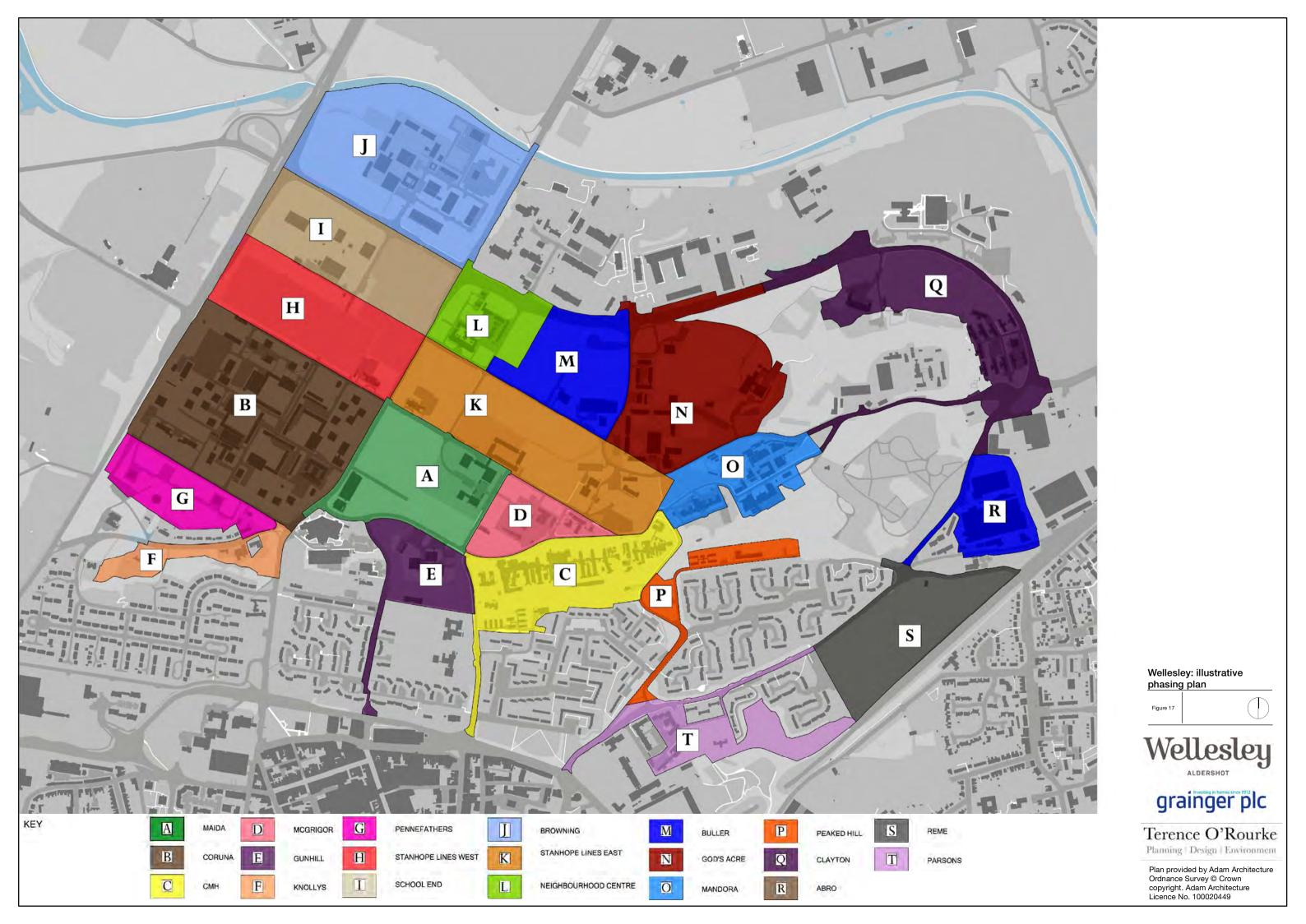
Wellesley SANG: Claycart carpark off-site works



Wellesley

grainger plc

Terence O'Rourke
Planning | Design | Environment







grainger plc